BIG SNOWY MOUNTAINS WMA KILLAM PROPERTY PROPOSAL





WILDLIFE HABITAT LAND PROJECT PROPOSAL

(vers. 4/2020)

1. Region: 5 Regional Supervisor: Barb Beck

Name of Applicant(s): Ashley Taylor

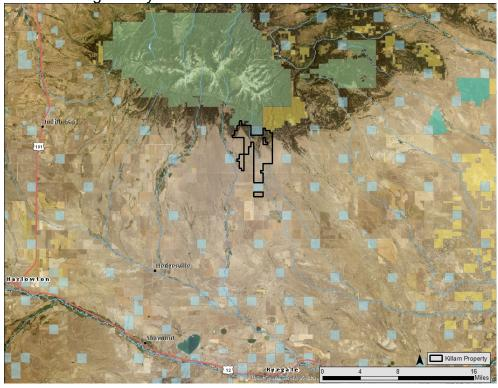
2. Date: 10/30/2020

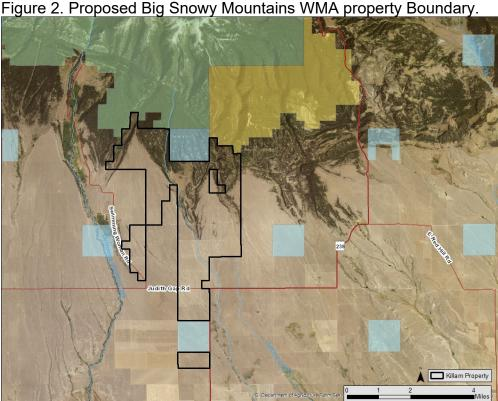
3. Project Name: Killam Property Proposed Big Snowy Mountains WMA

Type of Projet: Fee Title

- **4. Size**: The Killam Property for a proposed Big Snowy Mountains WMA consists of 8,380 deeded acres with 640 leased DNRC acres. This Killam property is adjacent to the BLM's Twin Coulee Wilderness Study Area (6,936 acres) and the USFS's Big Snowies Wilderness Study Area (88,696 acres).
- **5. Location**: The Killam property for the proposed Big Snowy Mountains WMA is approximately twenty (20) miles north of Ryegate in Golden Valley County in FWP Region 5.

 Map(s): Figure 1. Proposed Big Snowy Mountains WMA property boundary in relation to Big Snowy Mountains





7. Project Need (Limit to 1,500 characters) – up to 10 pts. The Killam property proposed Big Snowy Mountains WMA is in the foothills of the Big Snowy Mountains, an isolated mountain range of public ownership surrounded by privately owned foothills, typical of island mountain ranges in central Montana. This native mountain foothill habitat provides habitat for a diverse assemblage of species, including, elk, black bear, mule deer, pronghorn, and other native species populations, including at least 22 "Species of Concern". Therefore, these habitats are also beneficial in maintaining huntable and viewable populations of

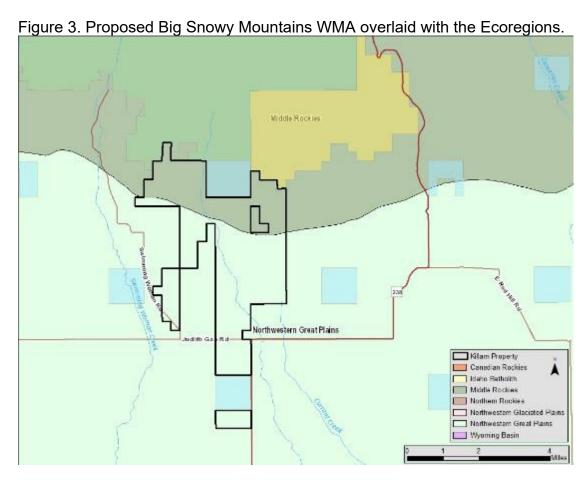
Habitat diversity on the property is evident as it is characterized as Middle Rocky Ecoregion and Northwestern Great Plains Ecoregion (Figure 3). Forested habitats consist of ponderosa pine, Douglas fir, Rocky Mountain juniper, and aspen. Large prairie grassland expanses provide winter range for elk, mule deer, and pronghorn. Native grass vegetation is a mix comprised mostly of rough fescue, Idaho fescue, and common forbs interspersed such as arrowleaf balsamroot and yarrow.

game and non-game species, both migratory and resident. Elevation ranges from

4,750 – 5,800 feet.

The landowner wants this property to be an FWP WMA. Fee title acquisition will ensure perpetual protection and management of the habitat to benefit wildlife and native plants. The property has interior fencing and water developments for a grazing system and a small house and outbuildings are on the property. The

property is surrounded by large absentee landowners who rarely allow recreational opportunities to the general public. This property will provide permanent access to incredible wildlife habitat and public recreation opportunities, including access to the Snowy Mountains Elk Population.

















































Statewide Habitat Criteria – up to 10 pts. The Killam property for the proposed Big Snowy Mountains WMA is entirely native mountain/foothill and prairie grassland habitats at the base of the Big Snowy Mountains. No farm/cropped land occurs on the property. The property is within the Middle Rocky and Northwestern Great Plains Ecoregions. The property's community type composition is approximately 67% Prairie Grassland 27% Conifer Dominated Forest and Woodland (xeric-mesic), 3% Deciduous Dominated Forest and Meadow, and 3% Riparian habitat. Approximately 70% of the ranch is within the State Wildlife Action Plan (SWAP) Tier I Terrestrial Community Type (human land use), 6% is Tier II and 24% is Tier III (Figure 4). Although approximately 2038 acres (24%) are categorized as Tier III because 80+ years ago they were last farmed, the acres function largely as Tier I habitat as these acres have recovered entirely back to native vegetation. Past logging areas and old burns are the Tier II habitat. The Killam property proposed Big Snowy Mountains WMA is within the Snowys Tier II Focal Area (SWAP 2015, Figure 5).

Merrell Springs Creek meanders for four miles through the middle of the property with intact aspen dominated riparian habitat including a few ponds and marshes. The proposed Big Snowy Mountains WMA is part of the watershed that feeds Currant Creek which is inhabited by Northern Red Belly Dace (Species of Concern).

Figure 4. Proposed Big Snowy Mountains WMA overlaid on the SWAP Terrestrial Community Type Tiers. Human disturbance to habitat is the lowest in Tier I and increases in Tiers II and III.

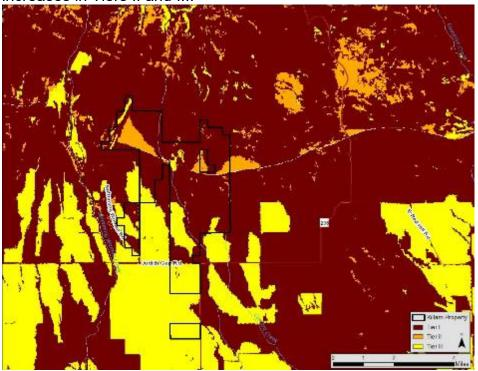
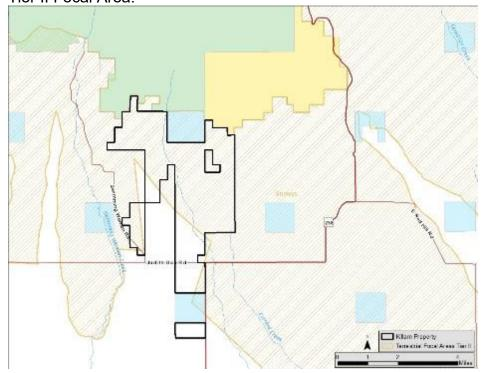


Figure 5. Proposed Big Snowy Mountains WMA overlaid on the SWAP Snowys Tier II Focal Area.



8. Project-Level Strategic Criteria

a) Site-Specific Habitat Values – up to 10 pts.

The Killam property for the proposed Big Snowy Mountains WMA provides excellent wildlife habitat in a diverse and species rich area that is largely inaccessible to the public. These private land mountain foothills include large prairie grasslands with conifer dominated forests that are critical in providing year-round habitat for wildlife species such as elk, mule deer, white-tailed deer, pronghorn and the occasional moose. Carnivores such as black bear, bobcat, mountain lion and the occasional wolf also use the property and neighboring landscapes. Nongame species such as golden and bald eagles, long-billed curlews, ferruginous hawks, and mountain plovers are also plentiful. Most of these species utilize the large expanses of native grassland. These forested and prairie grasslands also provide critical winter range for wintering elk, mule deer and pronghorn. During 2020 FWP winter elk surveys, 549 elk were observed in the vicinity of this property. Protections such as this proposed WMA and the addition of the Killam property are critical in large landscape conservation of these native habitats.

b) Threat Status: PICK ONE (and provide brief explanation)

- o IMMINENT **10 pts**: the land is proposed for activity within five years which will cause irreversible impacts.
- PROBABLE 5 pts: strong trends in the vicinity of property have been toward conversion of the habitat (e.g., subdivision; cropland conversion), but no specific threat is underway.
- POSSIBLE- 2 pts: sporadic occurrences for habitat conversion, which may happen to the property, particularly as it changes ownership.
- UNLIKELY 0 pts

Probable:

A change in ownership would likely result in the loss of FWP's ability to positively impact the habitat on this property through perpetual means. Many properties along the Big and Little Snowy Mountains have undergone landownership changes in recent years. These landownership changes are often to buyers primarily interested in recreation over agricultural values, along with associated public access limitations. The heightened interest in occupied elk habitat in this hunting district makes protection of these private lands extremely critical. This is a rare opportunity with a landowner in this area willing to take the time to go through the FWP process to sell this property.

c) Focal Priority – up to 10 pts.

Describe as follows:

- Does the proposal occur within a 2015 SWAP Regional Focus Area?
 (4 pts) Yes, Terrestrial Focal Area Snowys Tier II.
- o Is this proposal part of an ongoing multi-partner initiative? (3 pts) **No**
- Does the proposal comprise substantial grasslands within an FWP Grassland Initiative priority county? (3 pts) No
- Is the proposal within an identified priority area in a species or multispecies conservation plan? (3 pts) No
- Does the proposal support an identified connectivity area/corridor? (3 pts) No

The Killam property for the proposed Big Snowy Mountains WMA lies within three different community types identified for a greatest conservation need (CTGCN) as defined in SWAP. As part of habitat protection standards as outlined in SWAP, effort should be made to "continue to utilize Habitat Montana (FWP, 1994) and other funding sources to support opportunities to conserve high priority CTGCN through fee title acquisitions and conservation easements" (SWAP, 2015). This directive describes how diverse this landscape is and the importance of protecting it.

The property also provides habitat for at least three bird and one mammal species in greatest need of conservation (SWAP 2015). Per Montana Natural Heritage Program, there is one mammal and six bird Species of Concern on the property. All species present, or located nearby, can be influenced by land practices one private landowner implements.

d) Geographic Effectiveness – up to 10 pts.

The Killam property for the proposed Big Snowy Mountains WMA would be one contiguous block adjacent to the BLM's Twin Coulee Wilderness Area (6,936 acres) and the USFS's Big Snowies Wilderness Study Area (88,696 acres). Sum recreational access including the project is 101,309 acres. The conservation footprint of this project is bigger because the property is adjacent to public land.

Other potential funding sources may be available from organizations such as Montana Wilderness Association, Montana Fish and Wildlife Conservation Trust, Rocky Mountain Elk Foundation, Backcountry Hunters and Anglers, The Wilderness Society, and Montana Wildlife Federation. This is a unique opportunity to secure public access to public land in an ecologically diverse landscape that is currently inaccessible.

e) Contribute to hunting and fishing opportunity and other recreation – up to 10 pts.

The Killam property for the proposed Big Snowy Mountains WMA falls within FWP's Deer/Elk Hunting District (HD) 511, Antelope HD 501, and Bear Management Unit 580. The Big Snowy Mountains are an island mountain mange in central Montana that are rich in wildlife, especially elk, but have very few public access points to public land (Figure 6.) The lack of public access to elk is the largest contributing factor to the elk population being approximately 900% over objective. Therefore, any permanent public access we can secure to elk habitat is critical to potentially increase elk harvest. In addition, the central location of this property in Montana and proximity to Billings ensures it will receive substantial public use. Demand in this area is high for public access to mule deer, pronghorn, and black bear hunting in addition to elk.

The Killam property for the proposed Big Snowy Mountain WMA is adjacent to public land to the north but surrounded on the west and south sides by large landowners that do not allow public access. The east side is adjacent to property currently owned by Shodair Children's Hospital of Montana. Limited public hunting occurred on this property in the past. Wildlife viewing, photography, and hiking are other wildlife-related recreation available on these properties.

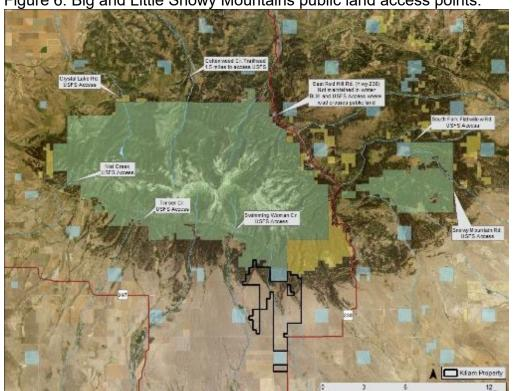


Figure 6. Big and Little Snowy Mountains public land access points.

f) Management Considerations – 10 pts.

The Killam property for the proposed Big Snowy Mountains WMA is owned fee title by David Killam. All taxes are paid and up to date. The property is currently grazed with approximately 400 cows for summer pasture. The meadows bordering over four miles of Merrills Spring Creek have been haved in the past but not in recent years. Wildlife and/or habitat monitoring needs may be justified to develop baseline information to better understand current wildlife presence and distribution and/or monitor, maintain and/or improve habitat conditions. Similar to other FWP WMA's, a management plan would be created to perpetually protect the wildlife habitat and recreational values associated with this property. The property is cross fenced into several pastures and is well watered with Merrills Spring Creek, multiple springs, wells, and reservoirs. Over the last year, the owner made significant water improvements on the southern portion of the property, providing ample water for livestock/wildlife on the property. The property is adjacent to a county road and has few interior roads which have a good gravel base. Weeds are present on the property but are at a manageable level.

REFERENCES

Montana Natural Heritage Program and Montana Fish, Wildlife & Parks. 2020b. Montana Species of Greatest Conservation Need List. https://apps.fwp.mt.gov/gis/maps/fwpMapper/ accessed on 5/27/2020.

Montan Natural Heritage Program and Montana Fish, Wildlife & Parks. 2020b. Montana Species of Greatest Inventory Need List. Accessed on 5/27/2020. https://apps.fwp.mt.gov/gis/maps/fwpMapper/

Montana's State Wildlife Action Plan. 2015. Montana Fish, Wildlife & Parks, 1420 East Sixth Avenue, Helena, MT 59620.