# 2017

## **FURBEARERS & TRAPPING**

Montana Hunting and Trapping Regulations



Apply for General Licenses, Special Licenses, and SuperTags Online: fwp.mt.gov

These regulations are adopted under the authority granted to the Fish & Wildlife Commission (F&W Commission ) per MCA 87-1-301 and are valid July 1, 2017 through June 30, 2018. The 2017 seasons, regulations and quotas were adopted by the Montana F&W Commission on August 10, 2017. Martha Williams, FWP Director.

#### License Requirements

The following licenses, with the exceptions noted under "Requirements", are available at Fish, Wildlife & Parks offices and most FWP license providers throughout the state. Mail-in applications are available online at the FWP website <a href="http://fwp.mt.gov">http://fwp.mt.gov</a>. The current years' trapper license is valid July 1 through June 30 of the following year.

**Bobcat License Requirements** – Bobcat may be taken only by resident trappers or hunters that purchase a trapper license no later than November 30.

**License Requirement Exemptions** – No license is required for resident trappers/hunters or nonresident hunters to take predatory animals and nongame wildlife.

Resident Hound Training License (RHTL) – Entitles license holder to use a dog or dogs to aid in pursuing mountain lions and bobcats during the hound training season from December 2 - April 14 of the following year per MCA 87-2-521. A person may not kill a mountain lion or bobcat with a RHTL.

License	Requirements	Cost		
Conservation	Required Prerequisite	\$ 8 Resident		
General Trapper, Resident	Available to resident conservation license holders 12 years of age or older. Purchase by Feb 28, 2018. Allows license holder to trap furbearers, hunt or chase bobcat. Deadline for bobcat validation is November 30, 2017.	\$10 Nonresident \$20		
Youth Trapper, Resident	Available to resident conservation license holders 6 through 11 years of age. Valid only for two furbearers – mink and muskrat. Purchase by Feb 28, 2018.	Free		
Landowner Trapper, Resident	Applicant must give legal description of owned or leased land, name, address and resident ALS number. License holder restricted to trapping and hunting only on their owned property and leased lands. Issued only through FWP offices. Deadline for bobcat validation is November 30, 2017. Purchase by Feb 28, 2018.	\$1		
Nonresident Trapper	Available only to nonresident conservation license holders 12 years of age or older, whose state of residence has nonresident trapper licenses available to Montana trappers. Issued only through FWP offices. Season Dates: October 16-April 15. Valid only for predatory animals, nongame wildlife, and wolves. Purchase by Feb 28, 2018.	\$250		
Special DNRC Recreational Use License	Required to trap on State School Trust Lands. Contact Montana Department of Natural Resources and Conservation to apply for this license (406-444-9726). Apply by Sept 30, 2017.	Free		
Hound Training, Resident (RHTL)	Available to resident conservation license holders 12 years of age or older. Purchase by Feb 28, 2018.	\$5		
Fur Dealer	Issued only through FWP Helena Headquarters, Law Enforcement Division. First time purchase any time but renewal must be by May 1.	\$10 Resident \$10 Agent * Nonresident		

\*Montana Nonresident fur dealer license cost is the same cost as a Nonresident fur dealer license in the home state of the applicant.

#### What's New and Reminders

#### What's New -

- Otter per-person take and possession limit in R1 and R2 increased from 2 to 3.
- Beginning with the 2018 license year, trappers will be required to have taken a state-certified Trapper Education course. For details on who must take the course see page 15 or visit http://fwp.mt.gov/hunting/trapping/.
- Beginning with the 2019 license year, two swivels, including a center swivel on the base of the trap, will be required for all ground set foothold traps. For details see page 15 or visit: http://fwp.mt.gov/hunting/trapping/

#### Reminders -

- Beginning in 2016 hunters or trappers harvesting a bobcat, otter or swift fox are required to turn in the complete lower jaw of bobcats, otter and swift fox for aging. You are no longer required to turn in the skulls of bobcat, otter or swift fox.
- Setbacks now apply to all public federal and state lands for the trapping of predators and non-game wildlife as well as furbearers at any time.
- Beginning in 2016 pelt tags will not be issued until hunters or trappers harvesting a bobcat, otter or swift fox provide a cleaned and air dried complete (both sides) lower jaw for aging.
- Limited fisher season see page 10.
- Special trapping regulations in Lynx Protection Zones

   see page 3.
- To trap bobcats, the general trapping license must be purchased by Nov 30, 2017.
- Wolverine quota is 0 in WMUs 1, 2, 3 and 4.
- Even though the 2017 furbearer season extends into the 2018 license year, the deadline to purchase 2017 licenses is February 28, 2018.
- See the 2017 Wolf Hunting and Trapping Regulations for all wolf trapping regulations and license requirements.
- Apprentice Hunters for details visit:

http://fwp.mt.gov/hunting/licenses/all/apprenticeHunter/default.html

#### Definitions

Fur Dealer – Any person or persons, firm, company or corporation engaging in or conducting wholly or in part the business of buying or selling, trading or dealing within the State of Montana, in the skins or pelts of any animal or animals, designated by the laws of Montana as furbearing or predatory animals. If such fur dealer resides in or the principal place of business is within the State of Montana, shall be deemed a resident fur dealer. All other fur dealers should be deemed nonresident fur dealers.

Furbearers – Furbearing animals are legally defined as beaver, otter, muskrat, mink, marten, fisher, wolverine, bobcat, swift fox and lynx . There is no season for lynx or for wolverine. ONLY MONTANA RESIDENTS MAY HUNT OR TRAP FURBEARERS — LICENSE REQUIRED.

**Ground Set** – Any trap originally set in or on the land (soil, rock, etc.). This includes any traps elevated less than 48 inches above the natural ground or snow level.

Nongame Wildlife – Any wild animal not otherwise legally classified by statute or regulation in Montana. Examples of nongame wildlife are badger, raccoon and red fox. LICENSE REQUIRED FOR NONRESIDENT TRAPPERS ONLY.

Other Sets – Includes any set not defined as a ground or water set, including without limitation, elevated sets originally set 48 inches or more above natural ground or snow level.

**Predators** – Predatory animals are legally defined as coyote, weasel, skunk and civet cat (spotted skunk). **LICENSE REQUIRED FOR NONRESIDENT TRAPPERS ONLY.** 

**Relaxing snare** – A relaxing snare has a snare lock that allows the snare loop to release constriction pressure on the captured animal when the cable is not taut (e.g., when the animal stops pulling it will loosen). This means that the locking device on the snare cable operates both ways allowing the snare cable to move back and forth to some degree. Locks that only close or that use springs or other powering devices to hold them closed are not considered relaxing snares. See page (15) for examples of relaxing snares.

**Trap** – Trapping means to take or participate in the taking of any wildlife protected by the laws of the state by setting or placing any mechanical device, snare, deadfall, pit or device intended to take wildlife or to remove wildlife from any of these devices.

Water Set – Any trap originally set in or on any body of water. This shall include traps on floats in the water and those that are set with a minimum of one-third of the trap submerged. The term water set applies to traps set on beaver dams, in bank holes and in the water at bank slides. This shall not apply to temporarily standing water resulting from any cause, such as rainfall, snow, runoff or flooding.

#### License and Permit Possession

- Licenses and permits <u>must be carried on your person</u> at all times while in the field hunting and/or trapping.
- Licenses and permits must be produced if requested by FWP Enforcement personnel.

#### **Youth Hunting Opportunities**

A resident or nonresident **youth 12 years of age or older** may hunt any game species for which their license is valid. Those who will reach 12 years of age by January 16, 2018 may hunt any game species, for which their license is valid, after August 15 of the 2017 license year. Proof of hunter education must be presented at the time of purchase.

An **Apprentice Hunter** is a resident or nonresident, 10-17 years of age, certified at an FWP office. This allows the youth to hunt some species, while accompanied by a mentor, without first completing a hunter education course. The Apprentice Hunter may not purchase a mountain lion, black bear or wolf license or apply for a bighorn sheep license or a hunting license or permit with a limited quota. The Apprentice Hunter may not purchase an elk license if he/she is under 15 years of age. Other restrictions apply. See our website for details at: http://fwp.mt.gov/hunting/licenses/all/apprenticeHunter/default.html

#### **General Trapping Regulations**

These regulations apply to trapping of furbearers, predators and nongame wildlife.

Checking and Placing Traps – Traps should be checked at least once every 48 hours. It is the trapper's responsibility to check his/her traps regularly. Failure to pick up traps or snares at the end of the trapping season or attending them in a manner that waste furbearing animals constitutes a misdemeanor per Montana law.

**Closures** – All National Parks, National Wildlife Refuges and Indian Trust or Tribal Trust lands are closed to trapping except as otherwise specified. For information or permits to trap on National Wildlife Refuges contact the local refuge manager.

**Disturbing Traps or Trapped Animals** – It is unlawful to destroy, disturb or remove any trap, snare or trapped wildlife belonging to a trapper without permission of the owner of the trap or snare, except that from March 1 to October 1 a landowner may remove any snare from owned or leased land if such snare could endanger livestock as per Montana law.

**Export** – When transporting game, furbearers or fish between Montana and Canada, whether for commercial or noncommercial purposes, you must complete a USFWS declaration form and inspection. Contact the Wildlife Inspector, U.S. Fish & Wildlife Service, Office of Law Enforcement, P.O. Box 165, 39825 Interstate 15, Sweetgrass, MT 59484 or call (406) 335-4350 or FAX (406) 335-4351.

**Exposed Carcass or Bait** – No trap or snare may be set within 30 feet of an exposed carcass or bait which is visible from above. Exposed carcass or bait is defined as the meat or viscera of a mammal, bird or fish, or any part thereof that is more than one pound in weight. Bleached bones are excluded.

**Game Animals** – It is unlawful to hunt any game animal with the aid of a trap or snare.

**Ground Sets Along Roads and Highways** – Ground sets using 7 x 7 inches and larger body-gripping traps, and all snares, are prohibited within the right of way of county roads, state and federal highways, and interstates. Along county roads with no defined right of way then these ground sets are prohibited within thirty (30) feet from the road center line.

Jaw spread sizes of common conibear traps:

 110 - 4.5 inches
 220 - 7 inches

 120 - 4.5 inches
 280 - 8 inches

 160 - 6 inches
 330 - 10 inches

**Hunter Education** – All persons born after January 1, 1985, are required to provide proof of completion of a Montana Hunter Safety and Education Course or a hunter safety course in any other state or province prior to applying for or purchasing a hunting license.

**Indian Reservations** – Contact Tribal Governments for information regarding trapping on Indian Land within the exterior boundary of Indian Reservations.

Fish, Wildlife & Parks will not provide CITES or state pelt tags for furbearers taken from Tribal or Indian Trust lands on reservations. Furbearers legally taken under state regulations with a Montana trapping license, during an open season, from deeded "fee" lands within the exterior boundary of a reservation may be tagged by a designated Fish, Wildlife & Parks employee.

**Landowner Permission** – Resident trappers and hunters must obtain permission of the landowner, lessee or their agent before trapping or hunting on private land. It is unlawful to set snares on private property without landowner permission per Montana law.

Nonresidents must obtain written permission from the landowner, lessee or their agent before trapping or snaring predatory animals and nongame wildlife on private property as per Montana law.

**Littering** – A person convicted of littering while hunting, trapping, fishing or camping shall forfeit their license or privileges to hunt, trap, fish or camp within Montana for a period of one year.

**Lynx Protection Zones** – As part of a 2015 legal settlement special regulations are required in areas identified as "Lynx Protection Zones" to protect lynx and help trappers avoid accidentally taking lynx in Montana. The special regulations for areas within the Lynx Protection Zones are:

- Rabbit or hare parts, whether for flagging purposes or for bait, may not be used within 30 feet of a set trap.
- The use of natural flagging such as bird wings, feathers, or pieces of fur may not be used within 30 feet of a set trap.
- The use of fresh meat baits is not allowed only tainted bait (bait >24 hours old) allowed.

- The use of Conibear or "body-gripping" traps are not allowed unless:
  - they are placed as part of a water set.
  - ▶ they are placed as part of an elevated set that does not include a leaning pole.
  - ▶ they have a jaw spread of less than or equal to 5 inches (a Conibear #120 or smaller).
  - ▶ they are placed in a leaning pole set with a pole diameter of no larger than 4 inches and with trap and bait set at least 48 inches above the ground; or
  - ▶ if they have a jaw spread of >5 inches, they are placed with the trigger recessed a minimum of seven inches and contained in a wood, plastic, or metal enclosure or cubby with an opening no larger than 52 square inches.
- For trappers targeting bobcat, the use of foothold or leghold traps are not allowed unless they:
  - ▶ have an inside jaw spread of less than or equal to 5 3/8 inches:
  - ▶ are placed in a leaning pole set with a pole diameter of no larger than 4 inches and with trap and bait set at least 48 inches above the ground; or
  - ▶ are equipped and set with a minimum 10 pound pan tension device.
- The use of snares are not allowed unless they:
  - ▶ have a cable diameter greater than or equal to 5/64 inches;
  - ▶ have loops that are larger than 8 inches measured from side to side; and
  - ▶ are equipped with a breakaway lock device designed to release when more than 350 pounds of force is applied (all snares must be equipped with a relaxing device).
  - ▶ all snares in Lynx Protection Zones must be equipped with a relaxing device.
- All leaning pole sets must use poles that are no larger than 4 inches in diameter and with trap and bait sets at least 48 inches above the ground.
- "Take" of lynx is not allowed due to their federal status as a threatened species. Incidental captures, whether the lynx is released uninjured, is injured, or killed are all considered "take" according to the definition set by federal law and used by the U.S. Fish and Wildlife Service.
- Any incidentally caught lynx that is uninjured must be immediately released, if possible. Any trapper who accidentally takes a lynx is required to notify a designated FWP employee or an FWP Regional Officeas soon as possible or within 24 hours. Persons who know about the taking of a lynx shall report it by calling 1-800-TIP-MONT (800-847-6668).
- Trappers targeting bobcat are required to visually check their traps at least once every 48 hours.
- · Trappers are strongly encouraged to not set traps if lynx are observed in an area or if lynx tracks are identified. Trappers are also strongly encouraged to use live traps (e.g. box trap) and carry catchpoles to aid in the safe release of non-target species.

Lynx Season Closed – Incidentally trapped lynx that are uninjured must be released immediately and the incident must be reported to a designated FWP employee within 24 hours of release. If a lynx is injured, trappers must immediately notify a designated FWP employee or an FWP Regional Office, to determine disposition and/ or collection of the animal.

Montana Stream Access Law – This law does not allow access for trapping or snaring. Trappers are required to obtain permission from the landowner to trap or snare on navigable streams and rivers between the low and high water marks. Permission is required on private land for all non-navigable streams.

Non-Target Species – Trapping or snaring of non-target species could constitute a violation of state law as per Montana law. Protected birds or mammals found in traps, uninjured shall be released on site. Trappers that accidentally trap or snare protected animals that cannot be released uninjured must immediately notify a designated Fish, Wildlife & Parks employee for assistance to determine disposition and/or collection of the animal.

Occupied Dwellings – Ground sets, including all snares, are prohibited within 1000 feet of an occupied dwelling without written notification of the occupant(s).

Recorded Animal Sounds - It is illegal to use any recorded or electrically amplified bird or animal calls or sounds or imitations of bird or animal calls or sounds to assist in the hunting, taking, killing or capturing of any wildlife except predatory animals, wolves, and those birds not protected by State or Federal law.

Snares - All snares are required to be equipped with a breakaway lock device designed to release when more than 350 pounds of force is applied. Breakaway snares must be fastened to an immovable object solidly secured to the ground. The use of drags is prohibited on snares. All snares in Lynx Protection Zones must be equipped with a relaxing device. All bobcat snares in Trapping Districts 1, 2, and portions of 3, 4, and 5 (see map on page 8) must be equipped with a relaxing device.

Snares must be set in a manner and at a time so as not to duly endanger livestock. A trapper who injures livestock in a snare is liable for damage and this constitutes a misdemeanor.

Appropriate breakaway snares and relaxing devices for snares are listed on page 15.

State School Trust Land - A resident Conservation License allows hunters, anglers and trappers access to all legally accessible State School Trust lands. However, licensed trappers are required to obtain a free Special Recreational Use License (SRUL) from the Montana Department of Natural Resources and Conservation (DNRC) prior to trapping or snaring on State School Trust lands. Trapping may be restricted to those State School Trust lands as approved in the SRUL. For further information on how to obtain a SRUL, contact one of the following DNRC offices. The deadline to apply for a SRUL is September 30.

### **DNRC Headquarters** Trust Land Management USDA Building, 613 NE. Division

PO Box 201601 Helena. MT 59620 406-444-1868

#### Northwestern Land Office 655 Timberwolf Parkway, Suite 1

Kalispell MT 59901 406-751-2240

#### **Southwestern Land Office**

1401 27th Avenue Missoula MT 59801 406-542-4200

#### **Central Land Office**

8001 N Montana Avenue Helena MT 59601 406-458-3500

## **Northeastern Land Office** Main

Lewistown, MT 59457 406-538-7789

#### Southern Land Office

Airport Industrial Park Billings MT 59101 406-247-4400

#### **Eastern Land Office**

321 Main Street Miles City MT 59301 406-232-2034

#### **Glasgow Unit Office** 224 Sixth Street South Glasgow MT 59230 406-228-2430

State Game Preserves, FWP Wildlife Management Areas (WMA), FWP Fishing Access Sites (FAS) and Parks -All state game preserves are open to furbearer trapping. Wildlife Management Areas with big game winter range, unless otherwise posted, are closed to public entry from the day following the end of the general deer/elk season or December 1, whichever is later, to noon on May 15 each year,

as posted (the Blackfoot-Clearwater WMA closes November 10). Trapping on Fish, Wildlife & Parks lands which includes WMA, FAS, and State Parks requires written authorization of the area manager or a department employee for land not having a resident manager. Conditions for permission to trap on FWP lands may require special regulations or restrictions that differ from standard regulations or dates in this booklet. Beaver Creek Park is open to trapping only by permission obtained from the Hill County Park Board.

**Trap Identification** – Metal identification tags must be fastened to all traps and snares as per Montana law. Metal tags must bear the name and address of the trapper or a personal identification number, which is the trappers date of birth and ALS number.

Tags should be attached to the end of the snare, chain or other anchoring material at the end farthest from the portion of the device which holds the animal.

Landowners who trap on their own lands and irrigation right-ofway contiguous to their land do not need to tag traps or snares. **Trapping on Public Land** -

The following regulations and setbacks apply to all public federal and state lands for the trapping of furbearers, predators and non-game wildlife at any time. See the 2017 Wolf Regulations for wolf setbacks.

- Ground sets using 7 x 7 inches and larger body-gripping traps must have the trigger recessed a minimum of seven (7) inches in a wood, plastic or metal enclosure or cubby that provides a maximum opening of 52 square inches or less.
- Campgrounds and Recreational Sites ground sets including snares are prohibited within 1000 feet of a designated campground or recreation site that is accessible by highway vehicle. This includes areas such as but not limited to boat ramps or fishing access sites that have construction improvements or are accessible by highway vehicle at any time of the year. Roads closed year-round to highway vehicles are not subject to these setbacks, for instance kelly-humped roads that are inaccessible to highway vehicles but are accessible by snowmobile.
- Lake Como Ski Area Ground sets are prohibited from December 1 to March 31. The area is defined as that portion of the Bitterroot National Forest, and Ravalli County, lying within the following described boundary: Beginning at the junction of U.S. Forest Service Roads (FS) 550 and 550A, then south and west on FS 550A to its junction with FS 13201, then north on said road to its junction with FS 550, then east on said road to its junction with FS 550A, the point of beginning.

- Roads and Trails ground sets including snares require a 50-foot setback from the edge of roads having any type of motorized use at any time of the year and from hiking trails that are designated by administrative signs or numbers.
- Trailheads ground sets are prohibited within 300 feet and lethal ground sets and snares are prohibited within 1000 feet of a designated or marked trailhead that is accessible by highway vehicle at any time of year.

#### **Furbearer Regulations**

Taking of furbearers during the open season by any means other than trapping or snaring is prohibited, unless otherwise stated.

**Captures of Domestic Dogs**— To improve understanding of accidental dog captures in traps or snares, trappers must report such captures, excluding trappers' dogs, to an FWP regional office within **24 hours** of identifying the capture.

Closures – In Trapping District 2 the Blue Mountain and Pattee Canyon Recreation Areas, the Rattlesnake National Recreation Area (that portion lying outside and excluding the Rattlesnake Wilderness Area) and the Bass Creek Recreation Area are closed to furbearer trapping. For information or maps of these Special Recreation Areas, contact the local US Forest Service Office.

**Destroying Muskrat and Beaver Houses** – It is unlawful for any person to willfully destroy, open or leave open, a muskrat or beaver house. This shall not prohibit trapping in muskrat houses when authorized by the Commission as per Montana law.

**Dogs** – Dogs may be used to take bobcat as per Montana law, but no other animals defined by law as furbearing animals. Dogs may be used to hunt or chase bobcats within prescribed hunting hours and seasons.

**Harvest Data Reporting** – Trappers and hunters are required to personally provide harvest registration data for bobcat, otter, marten, fisher, and swift fox at the time the pelt is presented to a designated Fish, Wildlife & Parks employee for tagging.

**Hunting** – Bobcat is the only animal defined by law as a furbearing animal that may be taken by hunting per MCA 87-2-601. Hunting hours are one-half hour before sunrise to one-half hour after sunset.

Incidental Take – Trappers who accidentally capture a furbearer when the season is closed or trapper limit is met must notify a designated Fish, Wildlife & Parks employee residing in the trapping district where the animal was taken within 24 hours to arrange collection of the animal if the animal cannot be released uninjured. It is unlawful for any person to retain possession of an incidentally taken furbearer as per Montana law.

**Inspection** – Furbearers taken must be shown to FWP enforcement for inspection when requested per MCA 87-1-502.

- Expanded Setbacks Along High Recreational Use Trails and Roads A 500-foot setback from both edges of the trails and roads listed below is required for all ground set traps in Trapping Districts 1 and 3.
  - ▶ These setback rules do not apply to state or federal agency management or research efforts.

Region/Trapping District (TD)									
TD1	TD 3								
101	Hyalite Area	Bozeman Face Trails	West Bridger Mountains	Gallatin Canyon	Paradise Valley				
Blacktail Nordic Trail Big Fork Nordic Trail Round Meadow Nordic Trail Whitefish Legacy Trail Eureka Rails to Trails	• Lick Creek/Wildhorse trail #452 • History Rock loops trail #424 • Blackmore loops trail #423 • Crescent Lake trail #213 • West Shore trail #431 • E. Fork Road/Pallisade trail #433 • Grotto Falls trail #432 • Moser/Buckskin Road Loop • Maxy Loop trail #62	Bozeman Creek/Moser winter trail #850 & #851     South Cottonwood winter trail #852     Bear Canyon winter trail #848	• "M" trails #538, #511, #512 and #513 in Sec 27 T1S, R6E • Sypes trail #531 • Middle Cottonwood trail #586 • Truman Gulch trail #535	Porcupine trail #34     Beehive Basin winter trail #861	•Mill Creek trail #945 •Suce Creek trail #44				

Live Furbearers — Wild furbearers captured alive must be immediately killed or released. It is unlawful for a person to possess or transport wild furbearers alive as per Montana law. Live furbearing animals may not be possessed or transported except under the provisions of the fur farm or roadside zoo permits. It is unlawful to capture wild furbearers for fur farm stock as per Montana law.

**Marked or Radio-Collared Animals** – It is legal to harvest game animals that have radio collars, neck bands, ear tags and/or other markers, but markers and radio collars must be returned to FWP. Please report the killing of a marked animal to the local FWP office.

**Pelt Possession** – It shall be unlawful for any fur dealer or fur dealer agent to purchase or possess any untagged bobcat, otter, marten, fisher or wolverine, except those untagged furs originating outside Montana which are accompanied by an export permit or other documentation of lawful acquisition.

**Pelt Tags** – The pelt tag is required to remain attached to the pelt until tanned or after being exported.

**Penalties** – Persons convicted of knowingly taking, possessing or transporting furbearers or pelts in violation of the rules or laws, shall be fined not less than \$50 or more than \$1,000, imprisoned in the county jail for not more than 6 months, or both. In addition, such person shall forfeit his privilege to hunt, fish or trap for not less than 24 months. Civil restitution from \$100 to \$500 may be assessed for each illegal animal or pelt.

**Return to Kill Site** – As a condition of hunting and trapping in Montana, persons may be required to return to the kill site or trap site if requested to do so by a FWP employee.

**Snowmobile Use** – MCA 23-2-633 prohibits discharging a firearm from a snowmobile. It is also illegal to use a snowmobile for the purpose of driving, rallying, or harassing fur-bearing animals.

**Tagged Furbearers** – A number of furbearing animals have been tagged for scientific study. If one of these animals is captured, please notify the nearest game warden or regional office of the tag number or numbers and the locality of the capture.

**Two-way Communication**—Two-way electronic communication (radios, cell phones, text messages, etc.) may not be used to:

- hunt game animals or upland game birds, migratory birds or furbearers as defined in Montana law ("Hunt" means to "pursue, shoot, wound, kill, chase, lure, possess or capture."), OR
- avoid game checking stations, FWP enforcement personnel, or to facilitate illegal activity.
- When hunting mountain lions or bobcats with dogs, this rule applies when dogs are placed or physically released on tracks or a scent trail.

The rule shall not be interpreted to prohibit the possession or use of two-way radios for safety or other legitimate purposes, nor does it prohibit the use of radio tracking equipment to locate hounds when hunting mountain lions or bobcats.

**Waste of Furbearers** – Failure to pick up traps or snares at the end of the trapping season or attending them in a manner that waste furbearing animals constitutes a misdemeanor per Montana law.

#### Special Regulations

Fish, Wildlife & Parks owned Wildlife Management Areas (WMAs) are generally open to trapping, although special regulations apply to most WMAs. Contact the local WMA manager or the FWP Regional Office for information on how to obtain permission to trap on WMAs in the state. The following WMAs have special regulations in effect that require trappers to apply for a permit by September 15 to trap all or a portion of the area.

Beckman Wildlife Management Area – The Beckman Wildlife Management Area, Fergus County, is open to one trapper per trapping season. One trapper will be selected by a random drawing and permitted to trap furbearers and predators. Applicants should be aware that only limited populations of most furbearers exist on the WMA and that most access is by foot. No trapping will be allowed on the WMA until the end of upland game bird season. Applicants must possess a valid trapper's license to apply for this permit. Applicants must submit their name, address, phone number and ALS number by September 15 to:

Sonja Andersen, Beckman WMA Montana Fish, Wildlife and Parks Lewistown Area Resource Office PO Box 938 Lewistown, MT 59457

Blackfoot-Clearwater Wildlife Management Area – The Blackfoot-Clearwater Area is divided into two (2) trapping units (Clearwater River and Cottonwood Creek), and trapping is permitted during two (2) periods (November 1 – January 31; February 1 – April 15); with one trapper per unit and time period (4 trappers total). Trappers will be selected by random drawing. The first trapper will be asked to choose a unit and period, the second trapper drawn will be offered the remaining choices and so on. Each of the selected trappers shall be permitted to trap one limit of furbearers, including ten (10) beaver. Applicants must possess a valid trapper's license to apply for this permit. Applicants must submit their name, address, phone number and ALS number by September 15 to:

Scott Eggeman, Blackfoot-Clearwater WMA Montana Fish, Wildlife & Parks 3201 Spurgin Road, Missoula, MT 59801

Canyon Ferry Wildlife Management Area – The Canyon Ferry Wildlife Management Area is divided into two (2) trapping units with only one unit open to trapping in a given year. One trapper will be selected by a random drawing and will be notified which unit is open for trapping. Applicants should be aware that only limited populations of most furbearers exist on the WMA and that most access is by foot. No trapping will be allowed on the WMA until the end of the pheasant season. Applicants must possess a valid trapper's license to apply for this permit. Applicants must submit their name, address, phone number and ALS number by September 15 to:

Adam Grove, Canyon Ferry WMA Montana Fish, Wildlife & Parks POB 998, Townsend, MT 59644

Fish Creek Wildlife Management Area – The Fish Creek Wildlife Management Area is divided into seven (7) trapping units. Permitted trappers will be selected by random drawing. Trappers will be able to select a unit to trap in the order that names are drawn. Each selected trapper shall be permitted to trap a limit of furbearers and wolves, excluding beaver (the entire Fish Creek drainage is closed to beaver trapping). Trappers may also take predatory species within their permitted unit. Note: Because Trapping Unit #5 is within the WMA's winter closure area, trapping activity within Trapping Unit #5 will be limited to non-motorized travel-only after December 1. In addition, because Trapping Units #1 - #7 include State School Trust Land, trappers are reminded to obtain a Special Recreational Use License (application deadline September 30) from the Montana Department of Natural Resources and Conservation (DNRC) prior to trapping on School Trust Lands. All applicants must possess a valid trapper license and, if they wish to trap wolves, a valid wolf trapping certification # to apply for this permit. Applicants must submit their name, address, phone number and ALS number by September 15 to:

Liz Bradley, Fish Creek WMA Montana Fish, Wildlife & Parks 3201 Spurgin Road, Missoula, MT 59804

Freezout Lake Wildlife Management Area - The Freezout Lake WMA is divided into two (2) different trapping units for furbearers. One of these units consists of Pond 3 and is available for trapping to interested trappers by drawing only. Two trapping seasons are designated: fall (November 1 to December 31) and spring (January 1 to April 15). After March 15 no traps will be allowed in/on muskrat houses or hay bale nesting structures. Trappers and trapping units will be selected/ assigned by random drawing. Unless supply exceeds demand, any one trapper may trap only one unit and/or season per year. The second trapping unit consists of the main lake, Priest Lake and Ponds 1, 2, 4, 5 and 6. This second unit will be open to any/all interested trappers except those persons already holding drawn permission to trap Pond 3. Trapping, hunting and access within the waterfowl closure on the south end of the main lake is prohibited until November 20. Any part of the WMA that is open to public access is open to interested parties for the hunting and/or trapping of predators and nongame wildlife. Applicants must possess a valid trapper's license to apply. Applicants must submit their name, address, telephone number, ALS number and indicate the season for which they wish to be considered by September 15 to:

> Brent Lonner, Freezout Lake WMA Montana Fish, Wildlife & Parks POB 488, Fairfield, MT 59436

Lake Helena Wildlife Management Area – The Lake Helena Wildlife Management Area consists of one (1) trapping unit. A spring trapping season is designated: January 1 to April 15. No trapping will be allowed on the area until after the waterfowl hunting season. One trapper will be permitted to trap furbearers and predators. The trapper will be selected by a random drawing. Applicants must possess a valid trapper's license to apply for this permit. Applicants must submit their name, address, phone number and ALS number by September 15 to:

Jenny Sika, Lake Helena WMA Montana Fish, Wildlife & Parks 930 Custer Avenue West, Helena, MT 59601

Mt. Haggin Wildlife Management Area – The Mt. Haggin WMA consists of four (4) trapping units where a quota of four (4) licensed trappers shall be permitted to trap a limit of furbearers and wolves, including ten (10) beaver. Trappers will be selected by a random drawing. Trappers will be able to select an area to trap in the order that names are drawn. The last trapper selected will be assigned the remaining trapping area. Permission to trap wolves on Mt. Haggin WMA is extended only to those trappers that were successful in the drawing. Note: Because Trapping Unit #4 is within the winter closure area of the WMA (closed to all motorized travel December 2nd - May 15th), trapping activity in this unit will be limited to non-motorized travel only after December 1. In addition, because Trapping Units #3 and #4 include State School Trust Land, trappers are reminded to obtain a Special Recreational Use License (application deadline September 30) from the Montana Department of Natural Resources and Conservation (DNRC) prior to trapping on School Trust Lands. All applicants must possess a valid trapper license and, if they wish to trap wolves, a valid wolf trapping certification # to apply for this permit. Trappers wishing to take predators must contact Vanna Boccadori for a predator permit. The predator permit is valid only for animals classified as predators (i.e. coyotes) - it does NOT apply to wolves. Applicants must submit their name, address, phone number and ALS number by September 15 to:

Vanna Boccadori, Mt. Haggin WMA Montana Fish, Wildlife & Parks 1820 Meadowlark Lane Butte, MT 59701

Trail Creek Beaver Management Area – The Trail Creek trapping area is described as Joseph Creek from Chief Joseph Pass to the confluence with Trail Creek and Trail Creek downstream of this confluence to the National Forest boundary. The Trail Creek trapping areas consists of one (1) unit for beaver and otter. One (1) trapper will be selected by random drawing to trap this unit. The selected trapper shall be permitted to trap five (5) beaver. Applicants must possess a valid trapper's license to apply for this permit. Applicants must submit their name, address, phone number and ALS number by September 15 to:

Vanna Boccadori, Trail Creek Beaver Management Area Montana Fish, Wildlife & Parks 1820 Meadlowlark Lane, Butte, MT 59701

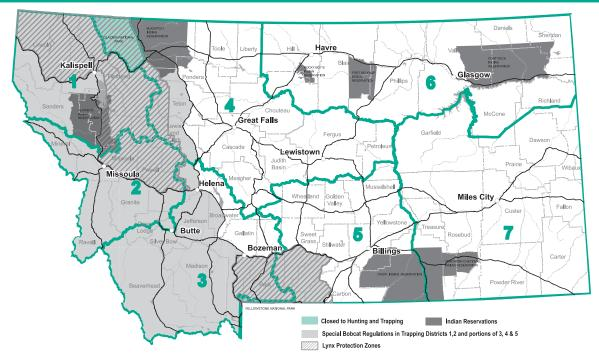
Upper Madison Beaver Management Area (refer to legal description) – The Upper Madison trapping area consists of seven (7) units for beaver and otter with quotas for each species. Trapping season is November 1 through April 15 by permit only. Trapping units will be allocated based upon a random drawing of written trapper applications. Trappers may select a trapping area in the order their names are drawn. Each of the selected trappers shall be permitted to trap five (5), or ten (10) beaver depending on the trapping area assigned. The last trapper selected will be assigned the remaining trapping area. Applicants must possess a valid trapper's license to apply for this permit. Applicants must submit their name, address, phone number and ALS number by September 15 to:

Julie Cunningham, Upper Madison Beaver Management Area Montana Fish, Wildlife & Parks 1400 South 19<sup>th</sup> Avenue, Bozeman, MT 59715

Warm Springs Wildlife Management Area – The Warm Springs Wildlife Management Area consists of three (3) trapping units for furbearers: Warm Springs Ponds Unit, Warm Springs Hospital Ponds Unit and the Job Corps Ponds Unit. Applicants should be aware that most of the access is by foot or in some areas, non-motorized boat. Selected trappers shall be permitted to trap one limit of furbearers each, including not more than five (5) beaver per trapping unit. Trappers may select a trapping unit in the order their names are drawn. The last trapper selected will be assigned the remaining trapping unit. Trappers wishing to take predators must contact the FWP Area Manager for a predator trapping permit. All trapping permits are valid through April 15. Applicants must possess a valid trapper's license to apply for this permit. Applicants must submit their name, address, phone number and valid trappers license number by September 15 to:

> Mike Thompson Warm Springs WMA Montana Fish, Wildlife & Parks Box A, Warm Springs, MT 59756

#### **Trapping District Boundaries**



See pages 12-14 for legal descriptions of Lynx Protection Zones and Trapping Districts.

#### **Furbearer Seasons**

The state is divided into legally described trapping districts or management units designated by numbers, wherein the season dates, limits and species of furbearers which may be taken are specified.

	2017 Furbearer Season Dates by Trapping District							
	1	2	3	4	5	6	7	
Beaver	Nov	. 1 - Apr	. 15		Sept. 1 - May 31			
Otter								
Muskrat			No	v. 1 - Ap	or. 15			
Mink								
Bobcat	Dec. 1 - Feb. 15 Dec. 1 - Mar. 1							
Marten	Dec. 1 - Feb. 15 Closed Season				Season			
Fisher	Dec. 1 - Feb. 15 Closed Season							
Wolverine	Closed Season							
Swift Fox	Closed Season					Closed Season		
Lynx	Closed Season							

#### **Montana Trapper Education**

Resident trappers are encouraged to participate in the voluntary trapper education program in your area or the annual Youth Trapper Camp. Contact an FWP regional office for more information.

#### **BEAVER -**

**Trapping District 1, 2 and 3 Season Dates:** November 1 – April 15 of the following year.

**Trapping District 4, 5, 6, and 7 Season Dates:** September 1 – May 31 of the following year. Exceptions include State Wildlife Management Areas and specific closures. See Special Regulations.

Limit - Unlimited.

Beaver that have been legally trapped can be dispatched with a firearm.

Owners and lessees of property being damaged by beaver or muskrat as described in MCA 87-6-602(2) may request a free permit to remove beaver or muskrat and may remove beaver or muskrat without a permit between June 1 - August 31. Please contact an FWP employee in your administrative region for further information and to request a damage control permit.

A person participating in a beaver or muskrat damage complaint must have in their possession the damage permit issued to the landowner (or a copy thereof) during control activities. Damaging beaver or muskrat may be removed by trapping or shooting. A person may possess beaver or muskrat under the damage permit.

**Closures** – All areas closed to beaver trapping are also closed to otter trapping.

**Broadwater County** – Those portions of Dry Creek, Confederate Gulch, White's Gulch, Avalanche Gulch, Eagle Creek, Crow Creek, Jenkins Creek on public land.

**Deer Lodge County** – The entire Dry Cottonwood Creek drainage.

**Gallatin County** – That portion of the Gallatin River and all of its tributaries above the Gallatin River Bridge at the Squaw Creek Ranger Station.

**Gallatin and Park Counties** – That portion of the Yellowstone River and all of its tributaries inside the Gallatin National Forest boundary above the Yellowstone River Bridge on Interstate Highway 90 at Livingston.

**Granite County** – The entire Smart Creek, Wyman Creek, Swamp Gulch Creek, and Sand Basin Creek drainages.

**Lewis and Clark County** – The Blackfoot River upstream from the mouth of Bartlett Creek including the entire Bartlett Creek drainage.

**Mineral County** – The entire Cedar Creek, Big Creek and Flatrock Creek drainages.

**Missoula and Mineral Counties** – The entire Fish Creek drainage.

**Missoula County –** Nine Mile Creek drainage above Pine Creek.

**Powell County –** The entire Pikes Peak drainage.

**Sweet Grass County** – That portion of the East Boulder River and all its tributaries from the Gallatin National Forest boundary upstream to the headwaters of the East Boulder River.

**Sweet Grass and Park Counties** – That portion of the Main Boulder River and all its tributaries from the mouth of Falls Creek upstream to the headwaters of the Main Boulder River.

**Teton County** – The entire Teton drainage including all tributaries of the South, Middle, West and North Forks of the Teton River, downstream to the National Forest boundary.

#### **BOBCAT** -

**Trapping District 1, 2 and 3 Season Dates:** December 1 – February 15 of the following year. A trapping license must be purchased and validated for bobcat by Nov 30.

**Trapping District 4, 5, 6 and 7 Season Dates:** December 1 – March 1 of the following year. License must be purchased and validated for bobcat no later than November 30.

Season will close with 48 hours notice upon reaching <u>or approaching</u> the trapping district quota, or on the season closure date, whichever occurs first.

Special Bobcat Regulations in Trapping Districts 1, 2 and portions of 3, 4 & 5 – To minimize the incidental capture of lynx, the following special bobcat regulations apply on public lands in Trapping Districts 1, 2 and portions of 3, 4 & 5: Bobcat Snares – All snares in bobcat sets must be equipped with a relaxing device. Additional restrictions apply to areas now designated as Lynx Protection Zones, see those rules on page 3, map on page 8 and legal descriptions on page 12.

**Limit** – A person may possess no more than a total of seven (7) bobcats per season from Trapping Districts 1, 2 and 3 in combination. A person may take and possess four (4) bobcats per season from Trapping District 1. A person may take and possess seven (7) bobcats per season from Trapping District 2. A person may take and possess five (5) bobcats per season from Trapping District 3. A person may take and possess an unlimited number of bobcats from Trapping Districts 4, 5, 6 or 7. The bobcat season on the Flathead Indian Reservation is closed.

**Quotas** – Current harvest status information may be obtained by calling 1-800-711-8727 or 406-444-9557, 24 hours a day or the FWP website at <a href="http://fwp.mt.gov">http://fwp.mt.gov</a>. The toll free line and website are updated by 1 p.m. (MST) every day.

<b>Trapping District</b>	1	2	3	4	5	6	7
Bobcat Quota	275	200	250	100	200	50	600

Furbearer seasons will close in 48 hours when a species quota is reached <u>or approached</u> prior to the end of the regular season. The F&W Commission has authorized the department to initiate a closure notice prior to reaching a quota or subquota when conditions or circumstances indicate the quota may be reached within the 48-hour closure notice period.

**Hunting Season** – Bobcat may be taken by hunting per MCA 87-2-601. Bobcat hunting is open each day one-half hour before sunrise to one-half hour after sunset during the open season. Bobcat chasing during the hunting season is open each day one-half hour before sunrise to one-half hour after sunset. Bobcats may not be hunted or taken except during legal bobcat hunting hours.

Dogs may be used to take bobcat as per Montana law, but no other animals defined by law as furbearing animals. Dogs may be used to hunt or chase bobcats within prescribed hunting hours and seasons.

Persons with a Trapper License validated for bobcat may legally chase bobcats during the open hunting season and anytime after the season is closed in Trapping Districts 1, 2, 3 until February 15 or Trapping Districts 4, 5, 6, 7 until March 1. A trapper license must be purchased and validated for bobcat no later than November 30 of the current year to be valid.

Nonresidents may not hunt or chase bobcats. Residents must possess a valid trappers license to hunt and chase bobcats or an RHTL to only chase bobcats.

Landowner permission is required to hunt on private land, including releasing dogs or chasing bobcats during the chase-only season.

**Hound Training Season –** 

Trapping District 1, 2 and 3: February 16 - April 14. Trapping District 4, 5, 6 and 7: March 2 - April 14.

A trapper license must be purchased and validated for bobcat by November 30 of the current year to be valid for chasing bobcat. Bobcat chasing is open each day one-half hour before sunrise to one-half hour after sunset. Dogs may be used to chase bobcats within prescribed seasons. All Wildlife Management Areas, National Wildlife Refuges and Deer, Elk and Mountain Lion Hunting District 282 are closed to the Bobcat Hound Training Season.

It is prohibited for a hound handler or bobcat hunter to release dogs on a bobcat track, or allow dogs to chase a bobcat, or hold a bobcat at bay, when the season is not open to hunting or chasing bobcats.

Bobcats may not be trapped to be later released for hunting and/or chasing with dogs. Wild furbearers captured alive must be immediately killed or released. It is unlawful for a person to possess or transport wild furbearers alive as per Montana law.

Reporting – Trappers and hunters are required to personally report their bobcat harvest within 24 hours by calling the statewide Fish, Wildlife & Parks reporting line at 1-877-FWP-WILD (1-877-397-9453 or 406-444-0356) so that FWP can monitor quota levels. Trappers are required to provide: name, telephone number, ALS number, species, date of harvest, trapping district, county, specific location (legal description), and sex when reporting a furbearer harvest. When reporting a furbearer harvest, it is unlawful to subscribe to or make any statement that is materially false.

Pelt Tagging – Trappers and hunters are required to personally present the pelt and lower jaws of each bobcat for tagging to a designated Fish, Wildlife & Parks (FWP) employee within ten (10) days after harvest. Trappers are required to provide harvest registration data for bobcat at the time the pelt is presented for tagging. Trappers and hunters unable to comply with the pelt tagging requirement due to special circumstances or the unavailability of local FWP personnel must still report their pelts within ten (10) days after harvest by contacting a regional office to make arrangements for tagging by FWP personnel. Pelts not presented or reported to FWP personnel within ten (10) days of harvest are subject to confiscation.

**Skulls** - You are no longer required to turn in the skulls of bobcat.

Turning in the Lower Jaw – Beginning in 2016 pelt tags will not be issued until hunters or trappers harvesting a bobcat have provided a **cleaned and air dried** complete (both sides) lower jaw for aging. Aging of harvested bobcats is important management information that is used in setting harvest quotas. Before you bring in the lower jaw of a bobcat please remove as much flesh as possible. You should also allow the jaw to dry in the open air. Do not use a storage or transport container made of plastic—use a paper bag or cardboard box instead. This will help prevent the jaw from decaying. The jaw will not be returned.

**Export** – A federal export permit is required in addition to a Montana CITES tag before the pelts of bobcat may be exported from the United States. For general information on federal export requirements contact: Wildlife Inspector, U.S. Fish & Wildlife Service, Office of Law Enforcement, P.O. Box 165, 39825 Interstate 15, Sweetgrass, MT 59484 or call (406) 335-4350 or FAX (406) 335-4351.

#### FISHER -

Fisher Management Unit Season Dates: December 1 – February 15 of the following year. Season will close with 48 hours notice upon reaching the Fisher Management Unit (FMU) quota or female subquota, or on the season closure date, whichever occurs first.

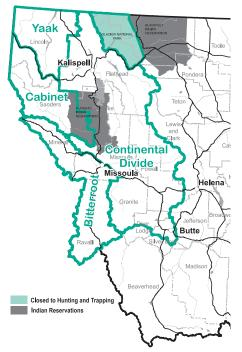
**Bitterroot FMU** – Portion of Trapping District 2: Mineral and Ravalli Counties, and that portion of Missoula County that is south of Interstate-90.

**Cabinet FMU** – Portions of Trapping Districts 1 and 2: Sanders County and that portion of Lincoln County that is south and west of Highway 2.

**Yaak FMU** – Portion of Trapping District 1: That portion of Lincoln County that is north and east of Highway 2.

**Continental Divide FMU** – Portions of Trapping Districts 1 and 2: All of Flathead, Lake, Powell, and Granite Counties, that portion of Missoula County that is north of Interstate 90, and all portions of Lewis and Clark, Deer Lodge and Silver Bow Counties that are west of the Continental Divide.

#### **Fisher Management Unit Map**



**Special Fisher Regulations in Trapping Districts 1 & 2** – To minimize the incidental capture of lynx, the following special fisher regulations apply on public lands in Trapping Districts 1 & 2: Leaning Pole Sets – Pole diameter must be no larger than 4 inches for pole sets with trap and bait 48 inches above the ground. Refer to new lynx protection zone rules on page 6, map on page 8 and legal descriptions on page 12.

Limit – A person may take and possess one (1) fisher per season.

**Fisher Quotas** – Current harvest status information may be obtained by calling 1-800-711-8727 or 406-444-9557, 24 hours a day or the FWP website at **fwp.mt.gov**. The toll free line and website are updated by 1 p.m. (MST) every day.

FMU	Bitterroot	itterroot Cabinet		Continental Divide	
Fisher Quota	5	1	0	0	
Female Subquota	1				

Furbearer seasons will close in 48 hours when a species quota is reached or approached prior to the end of the regular season. The F&W Commission has authorized the department to initiate a closure prior to reaching a quota or subquota when conditions or circumstances indicate the quota may be reached within the 48-hour closure notice period.

Reporting – Trappers are required to personally report their fisher harvest within 24 hours by calling the statewide Fish, Wildlife & Parks reporting line at 1-877-FWP-WILD (1-877-397-9453) or 406-444-0356 so that FWP can monitor quota levels. Trappers are required to provide: name, telephone number, ALS number, species, date of harvest, trapping district, county, specific location (legal description), and sex when reporting a furbearer harvest. When reporting a furbearer harvest, it is unlawful to subscribe to or make any statement that is materially false.

Pelt Tagging – Trappers are required to personally present the pelts of fisher for tagging to a designated Fish, Wildlife & Parks (FWP) employee within ten (10) days after harvest. Trappers are required to provide harvest registration data for fisher at the time the pelt is presented for tagging. Trappers unable to comply with the pelt tagging requirement due to special circumstances or the unavailability of local FWP personnel must still report their pelts within ten (10) days after harvest by contacting a regional office to make arrangements for tagging by FWP personnel. Pelts not presented or reported to FWP personnel within ten (10) days of harvest are subject to confiscation.

Carcasses – It is mandatory that the entire and intact carcass of all fisher be turned into Fish, Wildlife & Parks in good condition, at the time the pelt is presented for tagging. The skulls will be retained by Fish, Wildlife & Parks for processing and examination and then returned to the owner if requested. Good condition is defined as fresh or frozen and securely wrapped in such a manner as to have prevented decomposition in order that all tissue samples are suitable for lab analysis. Any fisher pelt that is presented for tagging without the carcass in good condition shall be subject to confiscation.

Incidental Take – Trappers who accidentally capture a furbearer when the season is closed or trapper limit is met must notify a designated Fish, Wildlife & Parks employee residing in the trapping district where the animal was taken within 24 hours to arrange collection of the animal if the animal cannot be released uninjured. It is unlawful for any person to retain possession of an incidentally taken furbearer as per Montana law.

#### LYNX - CLOSED SEASON

Lynx are protected by Federal law under the Endangered Species Act (see page 3 for details).

Avoid placing sets that might attract lynx.

Accidentally trapped lynx that are uninjured must be released immediately and the incident must be reported to a designated Fish, Wildlife & Parks employee within **24 hours** of release. If a lynx is injured, trappers must immediately notify a designated FWP employee or an FWP Regional Office, to determine disposition and/or collection of the animal.

#### **MARTEN** -

**Trapping District 1, 2, 3, 4 and 5 Season Dates:** December 1 – February 15 of the following year.

**Special Marten Regulations in Trapping Districts 1, 2 and portions of 3, 4 & 5** – To minimize the incidental capture of lynx, the following special marten regulations apply on public lands in Trapping Districts 1, 2 and portions of 3, 4 & 5: Leaning Pole Sets – Pole diameter must be no larger than 4 inches for pole sets with trap and bait 48 inches above the ground. See legal description for "Special Regulations in Trapping Districts 1, 2 and portions of 3, 4 & 5". Refer to new lynx protection zone rules on page 6, map on page 8 and legal descriptions on page 12.

**Avoid Incidental Capture of Fisher** – Marten trappers are encouraged to use cubby boxes with a closed front and 2  $\frac{1}{2}$  inch x 2  $\frac{1}{2}$  inch entrance hole to help avoid incidental catch of fisher.

Limit - Unlimited.

Pelt Tagging – Trappers are required to personally present the pelts of marten for tagging to a designated Fish, Wildlife & Parks (FWP) employee within ten (10) days after the close of the season. Trappers are required to provide harvest registration data for marten at the time the pelt is presented for tagging. Trappers unable to comply with the pelt tagging requirement due to special circumstances or the unavailability of local FWP personnel must still report their pelts within ten (10) days after the season closes by contacting a regional office to make arrangements for tagging by FWP personnel. Pelts not presented or reported to FWP personnel within ten (10) days after the end of the season are subject to confiscation.

Skulls - Marten skulls will not be collected.

#### MINK -

**Statewide Season Dates:** November 1 – April 15 of the following year except state Wildlife Management Areas and specific closures (See Special Regulations).

Limit - Unlimited.

#### MUSKRAT -

**Statewide Season Dates:** November 1 – April 15 of the following year, except state Wildlife Management Areas and specific closures (See Special Regulations).

Limit - Unlimited.

Traps may be set in muskrat houses provided the part removed is replaced after insertion of the trap and after removal of the trap. It is unlawful for any person to willfully destroy, leave open or partially destroy a muskrat house as per Montana law.

Owners and lessees of property being damaged by beaver or muskrat as described in MCA 87-6-602(2) may request a free permit to remove beaver or muskrat and may remove beaver or muskrat without a permit between June 1 - August 31. Please contact an FWP employee in your administrative region for further information and to request a damage control permit.

A person participating in a beaver or muskrat damage complaint must have in their possession the damage permit issued to the landowner (or a copy thereof) during control activities. Damaging beaver or muskrat may be removed by trapping or shooting. A person may possess beaver or muskrat under the damage permit.

#### OTTER -

**Statewide Season Dates:** November 1 – April 15 of the following year, except state Wildlife Management Areas and specific closures. See Special Regulations. Season will close with 48 hours notice upon reaching the trapping district quota, or on the season closure date, whichever occurs first.

**Limit** – A person may take and possess two (2) otter per season, except in Regions 1 and 2 a person may take and possess three (3) otter.

**Quotas** – Current harvest status information may be obtained by calling 1-800-711-8727 or 406-444-9557, 24 hours a day or the FWP website at <a href="http://fwp.mt.gov">http://fwp.mt.gov</a>. The toll free line and website are updated by 1 p.m. (MST) every day.

Trapping District	1	2	3	4	5	6	7
Otter Quota	28	25	36	8	4	2	4

Furbearer seasons will close with 48 hours notice when a species quota is reached <u>or approached</u> prior to the end of the regular season. The F&W Commission has authorized the department to initiate a closure prior to reaching a quota when conditions or circumstances indicate the quota may be reached within the 48-hour closure notice period.

**Closures** – All areas closed to beaver trapping are also closed to otter trapping.

Reporting – Trappers are required to personally report their otter harvest within 24 hours by calling the statewide Fish, Wildlife & Parks reporting line at 1-877-FWP-WILD (1-877-397-9453) or 406-444-0356 so that FWP can monitor quota levels. Trappers are required to provide: name, telephone number, ALS number, species, date of harvest, trapping district, county, specific location (legal description), and sex when reporting a furbearer harvest. When reporting a furbearer harvest, it is unlawful to subscribe to or make any statement that is materially false.

Pelt Tagging – Trappers are required to personally present the pelts of otter for tagging to a designated Fish, Wildlife & Parks (FWP) employee within ten (10) days after harvest. Trappers are required to provide harvest registration data for otter at the time the pelt is presented for tagging. Trappers unable to comply with the pelt tagging requirement due to special circumstances or the unavailability of local FWP personnel must still report their pelts within ten (10) days after harvest by contacting a regional office to make arrangements for tagging by FWP personnel. Pelts not presented or reported to FWP personnel within ten (10) days of harvest are subject to confiscation.

**Skulls** – You are no longer required to turn in the skulls of otter.

**Turning in the Lower Jaw** – Beginning in 2016 pelt tags will not be issued until hunters or trappers harvesting an otter have provided a **cleaned and air dried** complete (both sides) lower jaw for aging. Aging of harvested otters is important management information that is used in setting harvest quotas. Before you bring in the lower jaw of an otter please remove as much flesh as possible. You should also allow the jaw to dry in the open air. Do not use a storage or transport container made of plastic—use a paper bag or cardboard box instead. This will help prevent the jaw from decaying. The jaw will not be returned.

**Export** – A federal export permit is required, in addition to a Montana CITES tag, before the pelts of otter may be exported from the United States. For general information on federal export requirements contact: Wildlife Inspector, U.S. Fish & Wildlife Service, Office of Law Enforcement, P.O. Box 165, 39825 Interstate 15, Sweetgrass, MT 59484 or call (406) 335-4350 or FAX (406) 335-4351.

#### Recommendations to avoid incidental harvest of otter -

Otter inhabit rivers, streams, lakes, wetlands and ponds. If the otter season has closed, avoid trapping where otter sign is

evident. Look for tracks and scat while scouting or setting an area for beaver. When placing any kind of trap along a beaver pond, avoid putting sets near the dam crossover or near the inlet of the pond. One relatively otter-safe set utilizes



a castor mound on the edge of a pond. The castor scent will attract beaver while otter will generally be uninterested. Also, avoid setting near abandoned beaver lodges and bank dens. These sets are not productive for beaver, and otter will readily use them. Otter generally avoid areas where beaver are active, so make sets as close as possible to active lodges.

Size 330 body-gripping traps (Conibears) are one of the most commonly used beaver traps. The trap is also very effective for otter. With some minor alterations the 330 can be set to minimize accidental otter captures. Move the trigger as far as you can to one side of the trap and bend the trigger wires close together. You can also shorten the trigger length to four to five inches by cutting or bending the wires. Since otter are more slender than beaver, otter often glide through the trap without tripping the trigger. Beaver, which tend to be larger and slightly less agile, will likely hit the release trigger while moving through the trap.

If you use foothold traps to capture beaver, do not use them on dam crossovers, since otter often use these same areas. Castor mound sets with the trap set fairly deep are less likely to catch otter.

#### SWIFT FOX -

Portion of Trapping District 6 Open to Swift Fox (see legal description, page 14) Season Dates: November 1 – March 1 of the following year. Season will close with 48 hours notice upon reaching the trapping district quota, or on the season closure date, whichever occurs first.

**Limit** – A person may take and possess three (3) swift fox per season.

Swift Fox Quota: 10.

**Quotas** – Current harvest status information may be obtained by calling 1-800-711-8727 or 406-444-9557, 24 hours a day or the FWP website at <a href="http://fwp.mt.gov">http://fwp.mt.gov</a>. The toll free line and website are updated by 1 p.m. (MST) every day.

Furbearer seasons will close in 48 hours when a species quota is reached <u>or approached</u> prior to the end of the regular season. The F&W Commission has authorized the department to initiate a closure prior to reaching a quota when conditions or circumstances indicate the quota may be reached within the 48-hour closure notice period.

Reporting – Trappers are required to personally report their swift fox harvest within 24 hours by calling the statewide Fish, Wildlife & Parks reporting line at 1-877-FWP-WILD (1-877-397-9453) or 406-444-0356 so that FWP can monitor quota levels. Trappers are required to provide: name, telephone number, ALS number, species, date of harvest, trapping district, county, specific location (legal description), and sex when reporting a furbearer harvest. When reporting a furbearer harvest, it is unlawful to subscribe to or make any statement that is materially false.

Pelt Tagging – Trappers are required to personally present the pelts of swift fox for tagging to a designated Fish, Wildlife & Parks (FWP) employee within ten (10) days after harvest. Trappers are required to provide harvest registration data for swift fox at the time the pelt is presented for tagging. Trappers unable to comply with the pelt tagging requirement due to special circumstances or the unavailability of local FWP personnel must still report their pelts within ten (10) days after harvest by contacting a regional office to make arrangements for tagging by FWP personnel. Pelts not presented or reported to FWP personnel within ten (10) days of harvest are subject to confiscation.

**Skulls** – You are no longer required to turn in the skulls of swift fox.

Turning in the Lower Jaw – Beginning in 2016 pelt tags will not be issued until hunters or trappers harvesting a swift fox have provided a **cleaned and air dried** complete (both sides) lower jaw for aging. Aging of harvested swift foxes is important management information that is used in setting harvest quotas. Bring clean swift fox jaws. Before you bring in the lower jaw of a swift fox please remove as much flesh as possible. You should also allow the jaw to dry in the open air. Do not use a storage or transport container made of plastic—use a paper bag or cardboard box instead. This will help prevent the jaw from decaying. The jaw will not be returned.

#### **WOLVERINE – 0 QUOTA - NO HARVEST**

There is no trapping or harvest of wolverine allowed at this time.

Incidental Take – Trappers who accidentally capture a furbearer when the season is closed or trapper limit is met must notify a designated Fish, Wildlife & Parks employee residing in the trapping district where the animal was taken within 24 hours to arrange collection of the animal if the animal cannot be released uninjured. It is unlawful for any person to retain possession of an incidentally taken furbearer as per Montana law.

#### Lynx Protection Zone Legal Descriptions

#### **Greater Yellowstone Area -**

Those portions of Gallatin, Park, Sweet Grass, Stillwater and Carbon Counties lying within the following described boundary: Beginning at the intersection of Highway 191 and the Montana/ Wyoming boundary, then northerly along said highway to its intersection with Interstate 90, then easterly along said interstate to its intersection with Highway 78, then southerly along said highway to its intersection with Highway 212, then southerly along said highway to its intersection with the western edge of Section 20 (T8S, R20E), then easterly along the USFS/private land boundary to the northeast corner of the SE ¼ of Section 22 (T8S, R20E), then southerly along the USFS/private land boundary to its intersection with the Montana/Wyoming boundary, then west along said boundary to the point of beginning.

#### Northwest Montana -

Those portions of Lincoln, Flathead, Glacier, Lake, Missoula, Granite, Powell, Lewis and Clark, Teton and Pondera Counties lying within the following described boundary: Beginning at the westernmost point of the Montana/Canada boundary, then south along the Montana/Idaho boundary to its intersection with Highway 2, then southeasterly along said highway to its intersection Highway 35, then southerly along said highway to its intersection Highway 93, then southerly along said highway to its intersection with Interstate 90, the easterly along said interstate to its intersection with Highway 12, then easterly along said highway to MacDonald Pass, then northerly along the USFS/private land boundary and then the Glacier National Park/Blackfeet Reservation boundary to the Montana/Canada boundary, then westerly along said boundary to the point of beginning.

#### **Trapping District Legal Descriptions**

#### District 1 -

Those portions of Flathead, Lake, Lincoln, Lewis and Clark, Mineral, Missoula, Powell and Sanders counties within the following described boundary: Beginning at a point where the Continental Divide intersects with the Glacier National Park boundary at Marias Pass, then westerly and northerly along the Glacier National Park boundary to the Canadian line, then westerly along said line to the Montana-Idaho border, then southerly along said border to its junction with the Sanders-Mineral County line, then easterly along said county line to Trail 404 near Combest Peak, then east on Trail 404 to Miller Creek Loop Road, then along Miller Creek and Forest Road 7593 to Patrick's Knob, then southerly on Trail 1714 to Montana Route 135, then easterly along said route to Trail 242, then southerly along said trail to Clark Fork-Ninemile Divide, then easterly along said divide and Sanders County line to the Flathead Indian Reservation, then southeasterly and northeasterly along said Reservation boundary to the Swan-Clearwater Divide, then easterly and northerly along said divide to the Blackfoot-Flathead Divide at Wolverine Peak, then south, east and north along said divide to the Continental Divide at Triple Divide Mountain, then northerly along said divide to the Glacier National Park boundary at Marias Pass, the point of beginning.

#### District 2 -

Those portions of Deer Lodge, Granite, Lewis and Clark, Mineral, Missoula, Powell, Ravalli and Silver Bow Counties lying within the following described boundary: Beginning at Lookout Pass on the Montana-Idaho border, then in an easterly direction along the Mineral County-Sanders County line to U.S. Forest Service Trail 404 near Combest Peak, then east on said trail to Miller Creek Loop Forest Service Road, then east along said road to its junction with U.S. Forest Service Trail 415, then south and east on said trail to its junction with U.S. Forest Service Trail 1714, then south on said trail to the Clark Fork River at the Cascade Campground, then south along Forest Service Trail 242 to the Ninemile-Seigel Creek Divide, then easterly along said divide to the Flathead Indian Reservation, then southeasterly and northeasterly along said reservation boundary to the Swan-Clearwater Divide, then easterly and northerly along said divide to the Blackfoot-Flathead Divide, then southerly, easterly and northerly along said divide to the Continental Divide at Triple Divide Mountain, then southeasterly along said divide to Interstate 15, then in a southerly direction along said interstate to its junction with Interstate 90 at Butte, then west and north along said interstate to its junction with State Route1, northwesterly along said highway to State Route 274 (Mill Creek Road), then southerly along said route to the Continental Divide, then southwesterly along said divide to the Montana-Idaho border, then westerly and northerly along said border to Lookout Pass, the point of beginning.

#### District 3 -

Those portions of Beaverhead, Broadwater, Deer Lodge, Gallatin, Jefferson, Lewis and Clark, Madison, Meagher, Park, Silver Bow and Sweet Grass Counties lying within the following described boundary: Beginning at Mt. Tiny on the Continental Divide, then southwesterly along said divide to the Montana-Idaho border, then southerly and easterly along said border to the Yellowstone National Park boundary, then northerly and easterly along said boundary to the Stillwater-Yellowstone River Divide, then northwesterly along said divide to Columbine Pass and the Boulder River-Yellowstone River divide, then westerly and northerly along said divide to Elephant Head Mountain, then north down Mission Creek to the Yellowstone River, then east down the south bank of said river to the mouth of Duck Creek, then northwesterly along the west bank of said creek to the West Fork of Duck Creek then northwesterly along the west bank of said creek to the Shields-Yellowstone River Divide (Crazy

Mountain Divide), then northerly and westerly along said divide to the Shields-Musselshell River Divide, then westerly along said divide to the Smith-Shields River Divide and the head of the Middle Fork of Sixteen Mile Creek, then westerly down the south bank of said creek to the Meagher-Gallatin County line, then west along said line to the Broadwater-Meagher county line, then northwesterly along said line to the Broadwater-Lewis and Clark – Meagher County line, then northwesterly along the Lewis and Clark – Meagher County line until its intersection with USFS Rd #4143, then westerly along said road to the Beaver Creek Road (USFS Road #138), then northwesterly along said road to the Gates of the Mountains Wilderness boundary, then north and west along said line to the posted Beartooth WMA boundary fence near Humps cabin, then southwesterly along the Willow Creek-Elkhorn Creek Divide, then southwesterly along said divide to Willow Mountain, then along the Meriwether Canyon-Willow Creek divide, then southwesterly down the Meriwether Canyon-Mann Gulch Divide to the mouth of Meriwether Canyon on the east side of the Missouri River, then northerly up Holter Lake and the east shore of the Missouri River to Interstate -15, then southerly along said interstate to the junction with US Highway 287, then south on said highway to the bridge over Lyons Creek, then up said creek and the North Fork of Lyons Creek to the Continental Divide, then southeasterly along said divide to Interstate 15, then in a southerly direction along said interstate to its junction with Interstate 90 at Butte, then westerly and northerly along said interstate to its junction with State Route 1, then northwesterly along said highway to State Route 274 (Mill Creek Road), then southerly along said route to the Continental Divide, then southwesterly along said divide to Mt. Tiny, the point of beginning.

Trail Creek Beaver Management Area – Joseph Creek from Chief Joseph Pass to the confluence with Trail Creek and Trail Creek downstream of this confluence to the National Forest boundary.

Upper Madison Beaver Management Area – Those portions of Gallatin and Madison counties that include all of the Madison River drainage upstream from the Earthquake Lake Dam described as follows: Beginning at the outlet of Earthquake Lake Dam on the Madison River, then northerly to US Highway 287, then northeasterly to the intersection of Rock Creek, then up said creek to the Beaverhead-Gallatin National Forest boundary, then northerly on said boundary to the Madison River-Gallatin River divide, then easterly along said divide to the western boundary of Yellowstone National Park, then south along said boundary to the Montana-Idaho state line northerly and westerly to its intersection with Highway 87, then along highway 287 to the Madison River, easterly along said river to the outlet of Earthquake Lake Dam, the point of beginning.

#### District 4 -

Those portions of Cascade, Chouteau, Fergus, Glacier, Hill, Judith Basin, Lewis and Clark, Liberty, Meagher, Petroleum, Pondera, Teton and Toole counties lying within the following described boundary: Beginning at a point where the eastern boundary of Glacier National Park intersects the United States-Canada Boundary, then east along said boundary to the Liberty-Hill County line, then south on said line to the Marias River, then southerly along the east bank of said river to the Missouri River, then easterly along the south bank of said river to the Fort Peck Reservoir, then easterly and southerly along the south edge of said reservoir to the Musselshell River, then southerly along the west bank of said river to State Route 200, then west along said route to Winnett, then southwesterly on the Winnett to Roundup Road (FAS 244) to its junction with US Highway 87, then north on said highway approximately 4 miles to Flat Willow Creek, then westerly up said creek to the South Fork of Flat Willow Creek, then westerly up said creek to the Red Hill Road, then south along said road to the Snowy Mountain Divide, then westerly along said divide to the head of Meadow Creek, then westerly down said creek to US Highway 191, then south on said highway to the

Wheatland- Judith Basin county line, then westerly on said line and subsequently continuing westerly along the Meagher-Judith Basin County line to its junction with the Spring Creek-Whitetail Creek Road (Forest Service Road #274), then south on this road to US Highway 12, then southeasterly on said highway to its junction with Route 294, then southwesterly on said route to its junction with US Highway 89, then southerly along said highway to Sixteen-Mile Creek (near Ringling), then southwesterly along north bank of said creek to the Meagher-Gallatin County line, then west along said line to the Broadwater-Meagher county line, then northwesterly along said line to the Broadwater-Lewis and Clark - Meagher County line, then northwesterly along the Lewis and Clark - Meagher County line until its intersection with USFS Rd #4143, then westerly along said road to the Beaver Creek Road (USFS Road #138), then northwesterly along said road to the Gates of the Mountains Wilderness boundary, then north and west along said line to the posted Beartooth WMA boundary fence near Hump Cabin, then southwesterly along the Willow Creek-Elkhorn Creek-Porcupine Creek divide, then southwesterly along said divide to Willow Mountain, then along the Meriwether Canyon-Willow Creek divide, then southwesterly down the Meriwether Canyon-Mann Gulch divide to the mouth of Meriwether Canyon on the east side of the Missouri River. then northerly up Holter Lake and the east shore of the Missouri River to Interstate 15, then southerly along said interstate to the junction with US Highway 287, then south on said highway to the bridge over Lyons Creek, then up said creek and the North Fork of Lyons Creek to the Continental Divide, then northerly along said divide to the Glacier National Park boundary, then easterly and northerly along said boundary to the United States-Canada boundary, the point of beginning.

#### District 5 -

Those portions of Big Horn, Carbon, Fergus, Golden Valley, Meagher, Musselshell, Park, Petroleum, Stillwater, Sweet Grass, Treasure, Wheatland and Yellowstone counties lying within the following described boundaries: Beginning at Wolverine Peak where the Stillwater-Yellowstone River Divide meets with the Yellowstone National Park boundary, then northwesterly along said divide to Columbine Pass and the Boulder River-Yellowstone River Divide, then westerly and northerly along said divide to Elephant Head Mountain, then north down Mission Creek to the Yellowstone River, then east down the south bank of said river to the mouth of Duck Creek, then northwesterly along the west bank of said creek to the West Fork of Duck Creek, then northwesterly along the west bank of said creek to the Shields-Yellowstone River Divide (Crazy Mountain Divide), then northerly and westerly along said divide to the Shields-Musselshell River Divide, then westerly along said divide to the Smith-Shields River Divide and the head of the Middle Fork of Sixteen Mile Creek, then westerly down the south bank of said creek to Sixteen Mile Creek, then northwesterly along the south bank of said creek to US Highway 89, then north on said highway to its junction with Route 294, then northeasterly on said route to its junction with US Highway 12, then northwesterly on said highway to its junction with the Spring Creek-Whitetail Creek Road (Forest Service Road #274), then north on said road to the Meagher-Judith Basin county line, then easterly along said line and subsequently continuing easterly along the Wheatland-Judith Basin county line to its junction with US Highway 191, then northerly on said highway to its junction with Meadow Creek near Garniel, then northeasterly along said creek to the Snowy Mountain Divide, then easterly along said divide to its intersection with the Red Hill Road, then north along said road to South Fork Flatwillow Creek, then easterly along said creek to Flatwillow Creek, then easterly along said creek to US Highway 87, then southerly along said highway to Route 244, then northerly along said route to Winnett, then east along US Highway 200 to the Musselshell River, then south along the east bank of said river to the Melstone-Custer Road bridge, then south along the Melstone-Custer Road to Interstate 94 near Custer, then

east along said interstate to State Route 47, then south along said route to Interstate 90 at Hardin, then south along said interstate to the Montana-Wyoming state line, then westerly along said line to the Yellowstone National Park Boundary, then northerly and westerly along said boundary to the Stillwater-Yellowstone River divide at Wolverine Peak, the point of beginning.

Special Regulations in Trapping Districts 1, 2 and portions of 3, 4 & 5 – Those portions of Trapping Districts 1, 2, 3, 4 and 5 within the following described boundary: From the Montana-Idaho state line at the Canada border then east along said border to the Glacier National Park boundary and south and east along said boundary to Marias Pass then easterly along US Highway 2 to its intersection with US Highway 89 in Browning and then southeasterly along said highway to its intersection with US Highway 287 at Choteau and then southerly along said highway to its intersection with Interstate 90 near Three Forks and then easterly along said interstate to its intersection with State Route 78 at Columbus and then southerly along said route to its intersection with US Highway 212 at Red Lodge and then southerly along said route to the Montana-Wyoming state line and then along said state line to the Yellowstone National Park boundary and then west and south along that boundary to the Montana-Idaho state line and then westerly and northerly along said state line to the US-Canada border, the point of beginning.

#### District 6 -

Those portions of Blaine, Chouteau, Daniels, Garfield, Hill, McCone, Phillips, Richland, Roosevelt, Sheridan and Valley counties lying within the following described boundary: Beginning at a point where State Route 233 joins the Canadian Line (near the port of Willow Creek), then west along said border to the Hill-Liberty county line, then south along said line to the Marias River, then southerly along the east bank of said river to the Missouri River, then easterly along the south bank of said river to the Fort Peck Powerhouse, then southerly along the east shore of Fort Peck Reservoir to Big Dry Creek, then south along said creek to State Route 200, then east and northeast along said route to the North Dakota border, then north along said border to the Canadian border, then west along said border to State Route 233, the point of beginning.

Portion of Trapping District 6 for Swift Fox Season – Those portions of Blaine, Hill, Phillips, and Valley counties lying within the following described boundary: Beginning at a point where State Route 233 joins the Canadian Line (near the port of Willow Creek), then west along said border to the Hill-Liberty county line, then south along said line to US Highway 2, then east along said route to the junction with Route 537 at Hinsdale, then north along said route to the Milk River and the confluence with Rock Creek, then north along said creek to the Canadian border, then west along said border to State Route 233, the point of beginning.

#### District 7

Those portions of Bighorn, Carter, Custer, Dawson, Fallon, Garfield, McCone, Musselshell, Powder River, Prairie, Richland, Rosebud, Treasure, Yellowstone and Wibaux Counties lying within the following described boundary: Beginning at the junction of State Route 47 and Interstate 94, then west along said interstate to the intersection with the Melstone-Custer Road near Custer, then north along said road to Melstone, then east along US Highway 12 to the Musselshell River bridge, then north along the east bank of the Musselshell River to the Missouri River, then east and northeast down said river to the Fort Peck Powerhouse. then southerly along the east shore of Fort Peck Reservoir to Big Dry Creek, then south up said creek to Little Dry Creek, then east along State Route 200 to the Montana-North Dakota state line, then south to the Montana-Wyoming state line, then west along said state line to Interstate 90, then north along said interstate to State Route 47, then north along said state route to Interstate 94, the point of beginning.

#### **General Information**

#### Methods for Improving Efficiency, Selectivity and Animal Welfare

- Use pan tension devices to avoid non-target catches.
- · Use extra swivels and center-mounted chains to hold more animals and reduce the chance of injuries occurring.
- Use modern positioning techniques at dirt hole sets to increase selectivity.
- · Use short trap chains for most land sets and especially those targeted for fox and coyote.
- Use guarded "stop-loss" traps for muskrats in shallow water or dry land sets.
- Use dispatching methods that are quick and humane.
- Use trap sizes that are appropriate for the target species—foot pad catches are desirable for fox, coyote, raccoon, and most other animals because they cause fewer injuries.
- Use baits and lures that attract target species but not other animals.
- Use cage, box or species-specific traps near barns, outbuildings, and other locations where domestic animals may
- Use common sense in choosing set locations that maximize opportunities to catch target species and minimize opportunities to catch other animals.
- Use secure methods of attaching traps tailor methods to hold the largest species occurring in the area in case of an incidental capture.
- Use traps with laminated jaws where the risk of non-target catches is high.
- Use discretion and select trap site placement carefully when setting body-gripping traps.
- Use time to your advantage—do not set more traps than you
- Use early morning trap checks to reduce the time an animal is held, reduce its chances of pulling out, and avoid theft of traps and animals.

#### **Breakaway Snares**

Following are examples of commercially manufactured breakaway lock designs that meet regulation requirements to release at 350 pounds of force or less:

- Amberg Lock with release ferrule
- Gregerson Lock Snares
- · Snare Shop N. D. Lock and Stop
- · Breakaway J-Hooks
- · Breakaway S-Hooks
- Thompson Snares Thompson Release Lock

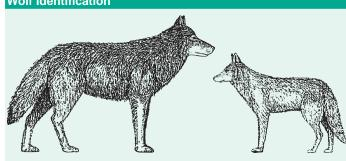
For information on dealers of breakaway lock devices and snares, contact the FWP State Furbearer Coordinator at 406-444-0042.

#### **Relaxing Snares**

A relaxing snare has a lock which allows the snare loop to loosen when an animal stops pulling against it. Below is a partial list of locks that are commercially available through snare and trap dealers and are considered relaxing locks, if they are not modified and are assembled with the appropriate snare cable diameter. Any alteration of a lock from its manufactured condition may affect performance and again, the cable size must match the lock to avoid the cable from becoming bound up at the lock.

- Relax-A-Lock
- Dakota Line's Low Pro
- Relaxing Washer Lock
- Quarter Washer Lock
- Berkshire Washer Lock

#### Wolf Identification



- 2.5 feet tall
- 5-6 feet long
- 70-120 pounds
- · Broad snout
- Round ears
- · Color light gray to black
- · Long, low howl
- · Track 4.5 inches wide,
- 5 to 5.5 inches long
- · Claws evident

#### COYOTE

- 1.5 feet tall
- · 4 feet long
- 30-40 pounds
- · Narrow snout
- · Pointed ears
- · Color light gray to brown
- · Track 2.5 inches wide, 2 to 2.5 inches long
- · Claws evident

#### **Future Trapper Education Requirements**

#### **Mandatory Trapper Education**

For the 2018 license year, trappers will be required to have passed a state or provincial-sanctioned Trapper Education Course prior to purchasing a license if they are:

• Purchasing a Montana trapping license for the first time.

For the 2019 license year and beyond, trappers will be required to have passed a state or provincial-sanctioned Trapper Education Course prior to purchasing a license if they are:

- Born after January 1, 1985, or
- Purchasing a Montana trapping license for the first time, or
- Convicted of violating FWP trapping regulations after Aug 10, 2017.

This will apply to all people trapping furbearers or wolves, and to anyone trapping coyote, weasel, skunk, fox, badger or racoon for recreational purposes. Pelts of coyote, weasel, skunk, fox, badger or racoon legally obtained while trapping for livestock or property protection can still be sold. It should be noted that furbearers and wolves cannot be legally trapped without a general trapping license.

State-sanctioned trapper education courses from other states and provinces will meet the education requirement. However, Montana's wolf trapping certification does not cover the fullbreadth of information that will be covered in the trapper education course and therefore does not fulfill the trapper education requirement. To trap wolves in Montana during the 2017-18 season, a person must have attended and completed either the Idaho or Montana wolf trapping certification class. Beginning in 2018, Montana's new trapper education course will also cover wolf trapping, and there will not be a separate wolf trapping course.

Houndsmen and others hunting bobcats, who will not otherwise be trapping, although required to buy a trapping license, are not required to attend mandatory trapper education.

#### **Future Trap Modification Requirements**


#### Minimum of two (2) Swivels in Ground-set Foothold Traps

Beginning with the 2019 trapping season, all ground-set foothold traps set for furbearers or wolves, and traps set by recreational trappers for coyote, weasel, skunk, fox, badger or racoon will be required to have a near-center swivel and an additional chain swivel.

### **Who To Contact** Bobcat, Otter, Fisher, Swift Fox and Wolverine 24-hour Harvest Reporting Number.....1-877-FWP-WILD (1-877-397-9453) Bobcat, Otter, Fisher, Swift Fox and Wolverine Quota Status (24 hours/day - 7 days/week)......1-800-711-8727 OR ......406-444-9557 **Mountain Lion Quota Status** (24 hours/day - 7 days/week)......1-800-385-7826 OR .......406-444-1989 Montana Fish, Wildlife & Parks State Headquarters 1420 East 6th Avenue, PO Box 200701 Helena, MT 59620-0701 406-444-2535 - fwp.mt.gov Hunter Education......406-444-9948 Parks Division (Montana State Parks)......406-444-3750 Hearing Impaired (use Montana Montana Fish, Wildlife & Parks Regional Headquarters **REGION 1** 490 N Meridian Road Kalispell, MT 59901......406-752-5501 **REGION 2** 3201 Spurgin Road Missoula, MT 59804......406-542-5500 **REGION 3** 1400 South 19th Bozeman, MT 59715......406-994-4042 **REGION 4** 4600 Giant Springs Road **REGION 5** 2300 Lake Elmo Drive **REGION 6** 1 Airport Rd Glasgow, MT 59230 ......406-228-3700 **REGION 7** 352 I-94 Business Loop, PO Box 1630 Miles City, MT 59301......406-234-0900 Montana Fish, Wildlife & Parks Area Resource Offices **Butte** 1820 Meadowlark Lane Butte, MT 59701......406-494-1953 Havre 2165 Hwy 2 East Havre, MT 59501 ......406-265-6177 Helena 930 Custer Avenue West Helena, MT 59602......406-495-3260

#### Cat Identification

Field identification characteristics of mountain lion, lynx, and bobcat—physical markings and tracks in the snow (Montana Fish, Wildlife & Parks, 1999).



- Note differences in tall length of lion and black markings on tip of lynx and bobcat tail.
- Lynx ear tufts are longer than bobcat ear tufts.
- Lion and lynx foot sizes are similar; bobcat is much smaller.
- Tracks are shown with shaded area representing impression of hair in the snow.
- Note track size and stride length differences between species.



Lewistown, MT 59457 ......406-538-4658

25,000 of copies of this public document were published at an estimated cost of \$0.13 per copy, for a total cost of \$3,278, which includes \$3,278 for printing and \$0 for distribution.

Lewistown

215 West Aztec Dr. PO Box 938