FUTURE FISHERIES IMPROVEMENT PROGRAM

REPORT TO THE 2009 LEGISLATURE AND FISH, WILDLIFE AND PARKS COMMISSION





1420 EAST 6TH AVENUE P.O. BOX 200701 HELENA, MT 59620

Prepared by: Habitat Protection Bureau, Fisheries Division

DECEMBER 2008

TABLE OF CONTENTS

| PAGE | ď |
|--|---|
| Introduction | |
| Appointed Future Fisheries Review Panel Members | |
| Program Goals | |
| Program Staffing (HB349) | |
| Program Staffing (HB647) | |
| Program Appropriations (Table 1) | |
| Program Projects and Expenditures (Tables 2, 3, and 4) | |
| Anticipated Expenses For Ensuing 10 Years | |
| Project Descriptions – 2007 | |
| Project Descriptions – 2008 | |
| Photo Illustrations of Typical Completed Projects | |
| Fisheries Monitoring Report 2008 | |

Cover photos

Center - Future Fisheries Review Panel receiving an award from the Blackfoot Challenge

Clockwise starting from upper left -

Future Fisheries Review Panel inspecting completed riparian enhancement project on Salmon and Rock creeks located in the Blackfoot River drainage

HDPE pipe being prepared for installation for a siphon to carry Republican Diversion water underneath Skalkaho Creek in the Bitterroot River drainage

Future Fisheries Review Panel inspecting completed channel restoration project on the South Fork Big Swamp Creek located in the Big Hole River drainage

Ruby Range tour participants inspecting completed channel restoration and instream flow enhancement project on Lazyman Creek located in the Ruby River drainage

MONTANA FISH, WILDLIFE AND PARKS Fisheries Division Habitat Protection Bureau

Future Fisheries Improvement Program And Bull Trout and Cutthroat Trout Enhancement Program

SUMMARY REPORT 1995-2008

Introduction

The Future Fisheries Improvement Program (HB349) provides funds for "the long term enhancement of streams and stream banks, in stream flows, water leasing, lease or purchase of stored water, and other voluntary programs that deal with wild fish and aquatic habitats." The Future Fisheries Improvement Program was supplemented in 1999 when the legislature enacted the Bull Trout and Cutthroat Trout Enhancement Program (HB647), which "provides for the enhancement of Montana bull trout and cutthroat trout populations through voluntary enhancement of spawning areas and other habitat for the natural reproduction of bull trout and cutthroat trout."

The enabling legislation for the Future Fisheries Improvement Program calls for Montana Fish, Wildlife and Parks to "present a detailed report to each regular session of the legislature on the progress of the future fisheries improvement program. The legislative report must include the department's program activities and expenses since the last report and the project schedules and anticipated expenses for the ensuing 10 years' implementation of the future fisheries improvement program."

This report summarizes the status of all projects that have been approved since the Future Fisheries Improvement and Bull Trout and Cutthroat Trout Enhancement programs began in 1995 and 1999, respectively, and includes a brief narrative description of all projects approved since the last reporting period, highlighting projects that restore habitat for bull trout and cutthroat trout (eligible for funding under HB647). Projects that restore habitat damaged by past mining activities and funded since the last reporting period also are identified – Collar Gulch near Lewistown and Whites Gulch near Helena. The report also summarizes activities and expenditures associated with the two programs since the last reporting period, as well as project schedules and anticipated expenses for the ensuing 10 years. Examples of successfully completed projects funded or partially funded through the two programs are included in the report using before and after photographs. Finally, monitoring results for numerous selected projects are summarized in detail in **Appendix A.**

Appointed Future Fisheries Review Panel Members

Review panel members during this report period included: **Jim Stone**, irrigator and rancher, Ovando; **Ann Schwend**, Ruby Valley Conservation District Supervisor,

Sheridan; Alan Johnstone, commercial rancher, Wilsall; Traci Sylte, stream restoration professional, Missoula; Brent Mabbott, fishery biologist, Butte; Chris Strainer, licensed angler, Trout Unlimited, Helena; George Golie, licensed angler, Great Falls; Ron Steiner, Plum Creek Timber Company, Columbia Falls; Chuck Dalby, hydrologist, Department of Natural Resources and Conservation, Helena; Marsha Marie Williams, high school student, Lewistown, 2007; Corey Sterling, high school student, Fairfield, 2008; Senator Steve Gallus, Butte; Representative Rick Jore, Ronan, Dr. Marvin Miller (Chairman), Bureau of Mines and Geology, Butte; and Tom Martin (ex-officio), Montana Department of Transportation, Helena. The Future Fisheries Improvement Review Panel met four times since last report – January 2007, July 2007, January 2008, and July 2008. Applications for funding to the Future Fisheries Improvement Program are due before January 1 and July 1 of each year to be considered for the subsequent funding period.

Program Goals

In 1995, the Future Fisheries review panel determined that potential projects must accomplish one or more of the following goals: 1) Improve or maintain fish passage; 2) Restore or protect naturally functioning stream channels or banks; 3) Restore or protect naturally functioning riparian areas; 4) Prevent loss of fish into diversions; 5) Restore or protect essential habitats for spawning; 6) Enhance stream flow in dewatered stream reaches to improve fisheries; 7) Improve or protect genetically pure native fish populations; or 8) Improve fishing in a lake or reservoir.

Program Staffing (HB349)

The enabling legislation for both the Future Fisheries Improvement Program and the Bull Trout and Cutthroat Trout Enhancement Program authorized the use of program funds for FTE's. HB 349 stated, "In order to implement (the program) the department may expend revenue from the future fisheries improvement program for up to two additional full-time employees." Subsequently, the Department allocated two FTE's to the program, but base dollars were utilized to fund these two FTE's rather than using funds from the program. Over the thirteen years the Future Fisheries Improvement Program has been in existence, program savings have totaled approximately \$1.6 million that, as a result, then became available for habitat projects through the program.

Mark Lere has been the Program Officer since November 1997. Mark is responsible for reviewing project applications, visiting the sites of proposed projects, communicating Department recommendations to the review panel, completing Montana Environmental Protection Act requirements, developing project proposals, coordinating with consultants and contractors who design and perform restoration projects, working with landowners and other citizens who need help in developing project proposals, implementation monitoring and maintaining a comprehensive program database.

Other program staff included fishery biologist George Liknes who was responsible for monitoring the effectiveness of completed projects, as well as developing and overseeing new projects. George left the position at the end of 2007 and his replacement, Linnaea Schroeer-Smith, began in early 2008 with the same responsibilities. Her monitoring report is presented in **Appendix A**.

Program Staffing (HB647)

Similarly, HB 647 stated, "In order to implement (the program), the department may expend revenue from the bull trout and cutthroat trout enhancement program for one additional FTE and one contractor to assist the review panel." The Department has used HB 647 program funds to fill this FTE, which was split among three individuals who, as a part of their positions, are required to organize and complete projects that are eligible for funding under the Bull Trout and Cutthroat Enhancement Program. A contractor has not been hired.

Biologist Lee Nelson (0.5 FTE, from HB 647) is responsible for westslope cutthroat trout restoration efforts in Montana Fish, Wildlife and Parks (MFWP) Region 3 - Bozeman management area). David Moser (0.25 FTE, from HB 647) is responsible for westslope cutthroat trout restoration efforts in MFWP Region 4 – Great Falls management area and Carol Endicott (0.25 FTE from HB 647) is assigned to develop and conduct habitat restoration for Yellowstone cutthroat trout in the upper and mid-Yellowstone River drainages located in MFWP Regions 3 and 5 – Bozeman and Billings management areas, respectively. Expenditures for FTE and operations associated with the Bull Trout and Cutthroat Trout Enhancement Program (HB 647) since the last report (covering the period from 11/1/06 through 10/31/08) totaled \$160,760.98 (\$112,104.25 from HB647, 02409, 380I1 and \$48,656.73 from HB647, 02022, EII31).

Program Appropriations

Appropriations to the two programs since their inception are summarized in **Table 1**. This summary includes \$510,000.00 earmarked by the 1995 legislature for projects to enhance fisheries in the Tongue River; an additional \$275,000 was appropriated towards this purpose by the 1999 legislature, but these latter dollars were not Future Fisheries program funds. These earmarked 1995 and 1999 funds were used to construct a fish screen on the T&Y Diversion to prevent the loss of fish down the diversion ditch. The Tongue River Project was jointly administered by the state of Montana, the Northern Cheyenne Tribe and the United States Bureau of Reclamation.

Program Projects and Expenditures

As of October 31, 2008, the Future Fisheries Review Panel and the Fish, Wildlife and Parks Commission have fully or partially approved funding for 526 projects since the program began in 1995. Of these, 381 have been completed, 17 are ongoing, 45 are pending and 83 have been cancelled for various reasons (**Table 2**). Approval of these projects has generated approximately \$24 million in matching contributions. **Table 3** details all projects approved by the Fish, Wildlife and Parks Commission, excluding cancelled projects, since program inception. **Table 4** details all projects that remain

active and includes all expenditures since the last report (November 1, 2006 through October 31, 2008). Narrative descriptions of all project approved since the last reporting period begin on page 19 and examples of successfully completed projects showing before and after photographs begin on page 30.

Anticipated Expenses For Ensuing 10 Years

Over the last 13 years since program inception, the Montana Fish, Wildlife and Parks Commission has committed, on average, about \$0.72 million per year to habitat enhancement projects. Over the next 10 years, we anticipate expending \$1.44 to \$2.0 million per biennium or \$7.2 to \$10 million over the next 10 years.

TABLE 1. A summary of legislative appropriations made to the Future Fisheries Improvement Program and the Bull Trout and Cutthroat Trout Enhancement Program (BT/CTT).

| SESSION | FUND AND SUBCLASS | AMOUNT |
|---------|---|---------------------------|
| 1995 | General License, 26306, E125 | \$510,000.00 |
| | River Restoration, HB5, 26301 | \$290,000.00 |
| | General License, HB349, 02409, ET30 | \$220,000.00 |
| | General License, HB349, 02409, ET2 | \$1,250,000.00 |
| 1997 | River Restoration, 02149, 28466 | \$70,000.00 |
| | General License, 02409, E131 | \$1,310,000.00 |
| 1999 | River Restoration, 02149, E190 | \$300,000.00 |
| | General License, 02409, E190 | \$1,170,000.00 |
| | General License, HB647, 02409, 380I1 (BT/CTT) | \$750,000.00 ^a |
| 2001 | River Restoration, 02149, EI115 | \$260,000.00 |
| 2001 | General License, 02409, EI115 | \$750,000.00 |
| | RIT, 02022, EI115 (BT/CTT) | \$850,000.00 |
| 2003 | River Restoration, 02149, EI131 | \$210,000.00 |
| | RIT, 02022, EI131 (BT/CTT) | \$700,000.00 |
| 2005 | River Restoration, 02149, EI150 | \$190,000.00 |
| | RIT, 02022, EI150 (BT/CTT) | \$1,000,000.00 |
| 2007 | River Restoration, 02149, EI170 | \$314,000.00 |
| | RIT, 02022, EI170 (BT/CTT) | \$1,000,000.00 |

^a Beginning in FY-2000, this appropriation was sued to pay for the one FTE and operating expenses that are eligible for the HB 647 source of funding. Additionally, \$198,465.00 was spent on habitat projects approved through the program.

TABLE 2. The status of projects funded by the Future Fisheries Improvement Program, by year, as of October 31, 2008.

| | # | # | # | # | |
|--------|----------|---------|---------|-----------|-------|
| YEAR | COMPLETE | ONGOING | PENDING | CANCELLED | TOTAL |
| 1996 | 41 | | | 7 | 48 |
| 1997 | 39 | | | 6 | 45 |
| 1998 | 39 | | | 10 | 49 |
| 1999 | 43 | | | 7 | 50 |
| 2000 | 36 | | | 8 | 44 |
| 2001 | 27 | | | 8 | 35 |
| 2002 | 34 | | | 7 | 41 |
| 2003 | 30 | 2 | | 9 | 41 |
| 2004 | 28 | 3 | | 8 | 39 |
| 2005 | 26 | 1 | 1 | 3 | 31 |
| 2006 | 17 | 6 | 8 | 9 | 40 |
| 2007 | 19 | 2 | 15 | 0 | 36 |
| 2008 | 3 | 2 | 21 | 1 | 27 |
| TOTALS | 381 | 17 | 45 | 83 | 526 |

TABLE 3. Future Fisheries Improvement Program project status as of October 31, 2008. Cancelled projects have been removed from this Table. Projects highlighted in bold and italicized were eligible for funding under House Bill 647 (Bull Trout and Cutthroat Trout Enhancement Program).

| FFI# | | PROJECT NUMBER, NAME & YEAR | APPLICANT | EXPECTED YEAR OF COMPLETION |
|--------|----|---|-------------------|---|
| | | 1996 WINTER FUNDING CYCLE | | |
| 001-96 | 1 | Cress Spring Creek Fence | Landowner | Complete |
| 002-96 | 2 | Dunham Creek Fish Screen | FWP/Landowner | Complete |
| 003-96 | 3 | O'Brien Creek Restoration | FWP/Landowner | Complete |
| 004-96 | 4 | Gold Creek Pool Development | FWP/Landowner | Complete |
| 005-96 | 5 | Rock Creek Restoration | Consult/Landowner | Complete |
| 006-96 | 6 | Steel Creek Restoration | FWP/Landowner | Complete |
| 007-96 | 7 | Cottonwood Creek-Dreyer Diversion | FWP/Landowner | Complete |
| 011-96 | 8 | Sweathouse Creek Enhancement | Landowners | Complete |
| 013-96 | 9 | Little Beaver Creek Riparian Fence | Landowner | Complete |
| 014-96 | 10 | Upper Big Hole River Flow Enhancement | USFWS/Landowner | Complete |
| 016-96 | | Whites Gulch Riparian Fence & Revegetation | USFS | Complete |
| 017-96 | | Deep Creek Channel Restoration | FWP/Landowners | Complete |
| 018-96 | 13 | Lake Francis Shoreline Stabilization | Cons. District | Complete |
| 020-96 | 14 | Dick Creek Restoration | USFWS/Landowner | Complete |
| 021-96 | 15 | Mol Heron Creek Flow Enhancement | Landowner | Complete (supplemented by 018-97) |
| 022-96 | 16 | Fort Peck Breakwater - Spawning Reef | ACOE | Complete |
| 024-96 | | Nelson Reservoir Spawning Vegetation | FWP | Complete |
| 025-96 | 18 | Nelson Reservoir Spawning Reef | FWP | Complete |
| 027-96 | 19 | Bear Paw Reservoir Spawning Enhancement | FWP | Complete |
| 028-96 | 20 | Slemmons Pond Dam Removal | FWP | Complete |
| 030-96 | 21 | Big Hole River Channel Restoration | TU/Landowner | Complete |
| 031-96 | 22 | Ruby River Bank Stabilization | FWP/Landowner | Complete |
| 033-96 | 23 | Dry Creek Rehab. & N. Fork Blackfoot | TU/Landowner | Complete |
| 036-96 | 24 | Madison Spring Creek Rehabilitation | Consult/Landowner | Complete |
| 037-96 | 25 | Elk Creek Rehabilitation | USFWS/Landowner | Complete |
| 039-96 | 26 | NCAT - Agrimet Flow enhancement | NCAT | Complete |
| | | 1996 SUMMER FUNDING CYCLE | | |
| 041-96 | 27 | Prickly Pear Creek Fence & Bank Stabilization | Landowner | Complete |
| 042-96 | 28 | St. Regis River Channel Restoration | FWP/Landowner | Complete |
| 043-96 | 29 | Little Sheep Creek Channel Restoration | USFS | Complete |
| 044-96 | 30 | Cottonwood Creek | FWP | Complete |
| 045-96 | 31 | North Fork Fish Screens | FWP/Landowner | Complete |
| 046-96 | 32 | Blackfoot River Bank Stabilization | Consult/Landowner | Complete |
| 048-96 | 33 | Blanchard Creek Riparian Fence | DNRC | Complete |
| 049-96 | 34 | Elk Creek Assessment | Watershed group | Complete |
| 050-96 | 35 | Beaverhead, Van Camp & Rattlesnake Slough | Landowner | Complete |
| 051-96 | | Bitterroot River Fence | Landowner | Complete |
| 053-96 | | Echo Lake Bass Rearing Habitat | Bassmasters | Complete |
| 054-96 | 38 | Magpie Creek Fish Passage | Landowner | Complete |
| 055-96 | 39 | Teton River Bank Stabilization | Cons. District | Complete |
| 056-96 | 40 | Canyon Creek Bank Stabilization | Landowner | Complete |
| 057-96 | 41 | Missouri River Bank Stabilization | Landowner | Complete |
| | | 1997 WINTER FUNDING CYCLE | | |
| 001-97 | 1 | Elk Creek Channel Restoration | Watershed group | Complete |
| 002-97 | 2 | Fisher River Channel Restoration | Cons. District | Complete |
| 003-97 | 3 | Stinger Creek Channel Restoration | Cons. Foundation | Complete |
| 004-97 | 4 | Middle Fork Rock Creek Riparian Fence | USFS | Complete |
| 005-97 | 5 | Clark Fork River Riparian Fence | Landowner | Complete |
| 006-97 | 6 | Grantier Spring Creek Channel Restoration | Landowner | Complete |

| FFI# | | PROJECT NUMBER, NAME & YEAR | APPLICANT | EXPECTED YEAR OF COMPLETION |
|---------|----|--|---------------------|-----------------------------------|
| 007-97 | 7 | Camp Creek Restoration | TU/Landowners | Complete (adds to 006-1999) |
| 009-97 | 8 | Chamberlain Creek Diversion | FWP/Landowner | Complete |
| 010-97 | | O"Brien Creek Channel Restoration | FWP/Landowners | Complete |
| 011-97 | 10 | N. F. Blackfoot Hoxworth/Williams Fish Screen | FWP/Landowners | Complete |
| 012-97 | 11 | Monture Creek Fish Habitat Enhancement | FWP/Landowner | Complete |
| 013-97 | 12 | Salmon Creek & Dry Creek Habitat Restoration | FWP/Landowner | Complete |
| 016-97 | 13 | Stone Creek Channel Restoration | FWP/Landowner | Complete |
| 017-97 | | Ruby River Channel Stabilization | FWP/Landowner | Complete |
| 018-97 | 15 | Mol Heron Creek Fish Screen - supplement | Landowner | Complete (adds to 021-96) |
| 020-97 | 16 | Black Butte Creek Riparian Fence & Stabilization | USFS/Landowner | Complete |
| 021-97 | | Missouri River Bank Stabilization | TU/Landowner | Complete |
| 022-97 | 18 | Sun River Bank Stabilization Survey | Consult/Landowner | Complete |
| 023-97 | 19 | Elk Creek Bank Stabilization | Consult/Landowner | Complete |
| 024-97 | 20 | Big Spring Creek Restoration | FWP | Complete |
| 026-97 | 21 | Townsend Ranch Streams Restoration | USFS/Landowner | Complete |
| 027-97 | 22 | Bynum Reservoir Spawning Habitat | WU | Complete |
| 028-97 | 23 | Hauser Reservoir Spawning Habitat | WU | Complete |
| 031-97 | | Fresno Reservoir Spawning Habitat | FWP | Complete |
| | | 1997 SUMMER FUNDING CYCLE | | |
| 033-97 | 25 | Yellowstone River Bank Stabilization | FWP/Landowner | Complete |
| 034-97 | 26 | Mud Creek Channel Restoration | Cons. Foundation | Complete |
| 036-97 | 27 | Rock Creek Channel Restoration | USFS | Complete |
| 037-97 | 28 | Cottonwood Creek Culvert to Bridge Conversion | FWP/County | Complete |
| 038-97 | | McCabe Creek Culvert to Bridge Conversion | FWP/County | Complete |
| 039-97 | 30 | Johnson Creek Culvert to Bridge Conversion | FWP/Landowners | Complete |
| 040-97 | | Gilbert & Shanley Creeks Project Repair | FWP/Landowners | Complete |
| 045-97 | | Mill Coulee Bank Stabilization | Consult/Landowner | Complete |
| 046-97 | 33 | Sun River Channel Survey | Cons. Dist./Consult | Complete |
| 047-97 | 34 | Sun River Bank Stabilization | Consult/Landowner | Complete |
| 050-97 | 35 | Canyon Creek Channel Restoration | NRCS/Landowner | Complete |
| 051-97 | 36 | Boulder River Channel Stabilization | Consult/Landowner | Complete |
| 052-97 | 37 | Careless Creek Bank Stabilization | NRCS/Landowner | Complete |
| 055-97 | 38 | Muskrat Creek Migration Barrier | FWP/USFS/BLM | Complete |
| 056-97 | 39 | Yellowstone River Bank Stabilization | FWP/Landowner | Complete |
| | | 1998 WINTER FUNDING CYCLE | | |
| 001-98 | 1 | Bear Paw Lake Shoreline Rearing Habitat | FWP | Complete |
| 003-98 | 2 | Beaverhead River Riparian Fencing | USFWS/Landowner | Complete |
| 004-98 | 3 | Big Creek Channel Restoration | Cons. Dist./Consult | Complete |
| 006-98 | 4 | Bynum Reservoir Spawning Habitat | WU | Complete |
| 007-98 | | Canyon Ferry Reservoir Spawning Habitat | WU | Complete |
| 010-98 | 6 | Deep Creek Channel Restoration | FWP/Landowner | Complete |
| 011-98 | 7 | East Fork Bull River Bank Stabilization | FWP/Landowner | Complete |
| 012-98 | 8 | Highwood Creek Bank Stabilization | Consult/Landowner | Complete |
| 013-98 | | Hughes Creek Channel Restoration | USFS | Complete |
| 014-98 | | Kleinschmidt Creek Channel Restoration | Consult/Landowner | Complete |
| 016-98 | 11 | Missouri River Bank Stabilization | TU/Landowner | Complete |
| 018a-98 | | Spring Creek Murphy Diversion Fish Passage | FWP/Landowner | Complete |
| 018b-98 | | North Fork Blackfoot River Haggert Diversion | FWP/Landowner | Complete |
| 018c-98 | | North Fork Blackfoot River Weaver Diversion | FWP/Landowner | Complete |
| 018d-98 | | Blackfoot River Bank Stabilization | FWP/Landowner | Complete |
| 026-98 | 16 | Spring Coulee Riparian Fence & Stabilization | Consult/Landowners | Complete |
| | | 1998 SUMMER FUNDING CYCLE | | |
| 027-98 | 17 | Big Creek Flow Enhancement | Landowners | Complete |
| 028-98 | | Bear Creek Channel Restoration | TU/Landowner | Complete |
| 029-98 | | Blackfoot River Water Conservation | FWP/Landowner | Complete |
| 030-98 | 20 | Cottonwood & McCabe Cr. Bridges (supplement) | FWP/County | Complete |
| 031-98 | 21 | McCabe Creek Habitat Enhancement | FWP/Landowner | Complete |
| 033-98 | 22 | Nevada Creek Douglas & Helmville Fish Ladders | FWP/Landowner | Complete |

| FFI# | | PROJECT NUMBER, NAME & YEAR | APPLICANT | EXPECTED YEAR OF COMPLETION |
|------------------|------------|--|---------------------|-----------------------------------|
| 034-98 | | Nevada Creek Quigley Fish Ladder | FWP/Landowner | Complete |
| 035-98 | | Nevada Creek Fish Friendly Diversion & Fence | FWP/Landowner | Complete |
| 036-98 | 25 | Nevada Spring Creek Culvert to Bridge Conversion | FWP/Landowner | Complete |
| 037-98 | 26 | Rock Creek Channel Restoration | TU/Landowner | Complete |
| 038-98 | 27 | Shanley Creek Diversion & Riparian Fence | FWP/Landowner | Complete |
| 039-98 | 28 | Wasson Creek Fish Friendly Diversion | FWP/Landowner | Complete |
| 042-98 | 29 | Careless Creek Bridge & Riparian Fence | NRCS/Landowners | Complete |
| 045-98 | 30 | Esp/Chamber Spring Creek Channel Restoration | CD/FWP/Owners | Complete |
| 051-98 | 31 | Ross Fork Rock Creek Fish Ladder | USFS | Complete |
| 052-98 | | Saddle Brook Pond Restoration | WU | Complete |
| 053-98 | 33 | Shields River & Elk Creek Riparian Fence | CD/Watershed Grp. | Complete |
| 054-98 | 34 | Smith Creek Riparian Fence | Landowner | Complete |
| 055-98 | 35 | Spokane Creek Channel Restoration | USFWS/Landowner | Complete |
| 056-98 | | Staubach Creek Fish Barrier | FWP | Complete |
| 057-98 | 37 | Sweetgrass Creek Riparian Fence | Landowner | Complete |
| 059-98 | | Thompson Chain of Lakes Habitat Structures | Bassmasters | Complete |
| 060-98 | 39 | Tiber Reservoir Spawning Habitat | Sportsmen's Club | Complete |
| 004.00 | | 1999 WINTER FUNDING CYCLE | CD/FWP | Complete |
| 001-99 | 1 2 | Big Hole River Stock Water | Landowner/FWP | Complete |
| 002-99 004-99 | | Big Hole River Stock Water Butler Creek Fence and Stockwater | Landowner/FWP | Complete |
| 004-99 | 4 | Bynum Reservoir Spawning Habitat | WU | Complete Complete |
| 005-99 | <u>4</u> 5 | Camp Creek Channel Restoration | Consult/Landowner | Complete (adds to |
| | | • | | 007-97) |
| 007-99 | 6 | Coal Creek Riparian Fencing | DNRC | Complete |
| 008-99 | 7 | Cottonwood Creek Bank Stabilization | Landowner/CD | Complete |
| 010-99 | | Douglas Creek Fish Passage | FWP | Complete |
| 012-99 | | | Landowner/FWS | Complete |
| 014-99 | | Horseshoe Lake Spawning Habitat | Bassmasters | Complete |
| 018-99 | | Prickly Pear Creek Bank Stabilization | Consult/Landowner | Complete |
| 020-99 | 12 | Rock Creek Water Salvage & Channel Restoration | Landowner/FWP | Complete (supplemented by 015-01) |
| 021-99 | 13 | Ruby River Feedlot Relocation | Landowner/NRCS | Complete |
| 023-99 | 14 | Smith River Stock Water | Landowner/CD | Complete |
| 024-99 | 15 | Sun River Bank Stabilization | Consult/CD | Complete |
| 025-99 | | Tenmile Creek Riparian Habitat | Watershed Group | Complete |
| 026-99 | | Warren Creek Channel Restoration | USFWS | Complete |
| 027-99 | 18 | S. Fork Willow Creek Riparian Fence | Landowner/FWP | Complete |
| 028-99 | 19 | Yellowstone River Huntley Fish Passage | Irrigation District | Complete |
| | | 1999 SUMMER FUNDING CYCLE | | |
| 030-99 | | Bad Canyon Creek Non-native Fish Removal | FWP | Complete |
| 031-99 | | Beaverhead/Poindexter Bank Stabilization | Landowner/FWP | Complete |
| 033-99 | | Big Coulee Creek Fish Barrier | FWP | Complete |
| 035-99 | | Canyon Ferry Reservoir Spawning Habitat | FWP | Complete |
| 037-99 | | Cottonwood Creek Fish Barrier | FWP | Complete |
| 038-99 | | Cottonwood Creek Fish Ladder Repair | TU/FWP | Complete |
| 039-99 | 26 | Daisy Dean Creek Off-site Water and Fencing | CD/Watershed group | Complete |
| 041-99 | 27 | Elk Creek (Artz) Channel Restoration | Landowner/FWS | Complete |
| 042-99 | 28 | | CD/FWP | Complete |
| 045-99 | | Little Prickly Pear Cr. Fish Screen | FWP/Landowner | Complete |
| 047-99 | | Lost Creek Corral Relocation | Landowner/FWP | Complete |
| 049-99 | 31 | Monture Creek Habitat Restoration | TU/Landowner | Complete |
| 050-99 | | Ninemile Creek Bank Stabilization & Fencing | Landowner | Complete |
| 051-99 | 33 | • | FWP TU/Landowner | Complete Complete |
| 052-99 | 34 | | | |

| FFI# | | PROJECT NUMBER, NAME & YEAR | APPLICANT | EXPECTED YEAR OF COMPLETION |
|------------------|----------|--|------------------------------|-----------------------------------|
| 053-99 | | Prospect Creek Channel Restoration | Watershed group | Complete |
| 054-99 | 36 | Racetrack Creek Riparian Fence & Channel Restoration | Landowner/FWP | Complete |
| 057-99 | 37 | Ronan Spring Cr. Channel Restoration | Community Found. | Complete |
| 058-99 | | Salmo Reservoir Lake Aeration | FWP | Complete |
| 059-99 | | Shields River Bank Stabilization | CD | Complete |
| 060-99 | _ | Shields River Bank Stabilization | CD | Complete |
| 061-99 | 41 | S. Fk. Smith River Off-Site Water & Fence | Landowner/CD | Complete |
| 063-99 | | Spring Creek Fish Barrier | FWP/Landowner | Complete |
| 066-99 | 43 | Staubach Creek Native Fish Protection | FWP/Landowner | Complete |
| 000.00 | | 2000 WINTER FUNDING CYCLE | CT Favor detice | Commission |
| 002-00 004-00 | 1 | Basin Creek Culvert Replacement | CT Foundation | Complete Complete |
| 005-00 | | Upper Big Hole River Offstream Water Bitterroot River Riparian Fence | Big Hole Watershed Landowner | Complete |
| 005-00 | | Bynum Reservoir Spawning Habitat | Walleye Unlimited | Complete |
| 007-00 | 5 | | Landowner | Complete |
| 009-00 | | | NRCS/Landowner | Complete |
| 010-00 | | Cottonwood Creek Fish Barrier | USFS | Complete |
| 012-00 | | | USFWS/Landowner | Complete |
| 013-00 | 9 | | Landowner | Complete |
| 015-00 | | Flint Creek Off-site Water and Riparian Fencing | FWP/Landowner | Complete |
| 017-00 | | Lost Creek Headgate Repair & Channel Restoration | FWP/Landowner | Complete |
| 018-00 | 12 | McCabe Creek Irrigation Efficiency | USFWS | Complete |
| 023-00 | 13 | Prickly Pear Creek Channel Restoration | FWP/Landowner | Complete |
| 024-00 | 14 | Prospect Creek Channel Restoration | Watershed group | Complete |
| 027-00 | | Ruby Creek Flow Enhancement | USFWS/Landowner | Complete |
| 028-00 | 16 | S.F. Musselshell River Fish Passage | DNRC | Complete |
| 030-00 | 17 | Stillwater River Side Channel Restoration | Landowner | Complete |
| 031-00 | | Sun River Channel Restoration | Consultant | Complete |
| 032-00 | 19 | | FWP/Landowner | Complete |
| 033-00 | | Tenmile Creek Riparian Restoration | Watershed Group | Complete |
| 035-00 036-00 | 21 22 | Virginia Creek Channel Restoration Warren Creek Channel Restoration | Landowner FWP | Complete Complete |
| 036-00 | | West Fork Wilson Creek Fish Barrier | FWP | Complete |
| 038-00 | | Yellowstone River Riparian Restoration | Consultant | Complete |
| 030-00 | 24 | 2000 SUMMER FUNDING CYCLE | Consultant | Complete |
| 041-00 | 25 | Big Creek Fish Screen | Landowner | Complete |
| 042-00 | | Bitterroot River Fish Screen | Ditch Company | Complete (adds to 033-2002) |
| 043-00 | 27 | Butler Creek Fish Passage | FWP | Complete |
| 044-00 | | Canyon Ferry Perch Spawning Habitat | FWP | Complete |
| 045-00 | | Dempsey Creek Corral Relocation | Cons. District | Complete |
| 046-00 | | Kolb Spring Creek Channel Restoration & Fencing | FWP/Landowner | Complete |
| 051-00 | | O'Brien Creek Riparian Fencing | FWP | Complete |
| 052-00 | | | Consultant | Complete |
| 053-00 | 33 | Silver Butte Fisher Creek Bank Stabilization | NRCS | Complete |
| 056-00 | | Tongue River Riparian Fencing | FWP/Landowner | Complete |
| 058-00 | 35 | <u> </u> | FWP | Complete |
| 059-00 | 36 | Region 6 Pond Aeration | FWP | Complete |
| 005.04 | | 2001 WINTER FUNDING CYCLE | 1 1 | 0. 1. |
| 005-01 | 1 | Dunkleberg Creek Habitat Enhancement | Landowner/TU | Complete |
| 006-01 | | | USFWS/Landowner | Complete |
| 007-01 | | Hauser Reservoir Perch Spawning Habitat | FWP | Complete |
| 008-01 009-01 | | Marshall and Deer Creeks Fish Screens Mill Creek Culvert Replacement | Landowners | Complete Complete (adds |
| 009-01 | Э | mm Greek Guivert Replacement | Landowners | to 020-04) |
| 010-01 | 6 | Missouri River Riparian Restoration | Landowner/TU | Complete |

| FFI# | | PROJECT NUMBER, NAME & YEAR | APPLICANT | EXPECTED YEAR OF COMPLETION |
|------------------|----|--|------------------------------|--|
| 011-01 | 7 | PinItar Creek Flow Enhancement | USFWS | Complete |
| 012-01 | 8 | Poorman Creek Flow Enhancement | TU/FWP | Complete (adds to 047-2002) |
| 013-01 | 9 | Rattlesnake Creek Side Channel Stabilization | Landowner | Complete |
| 014-01 | | Rock Creek Channel Restoration | TU/Landowner | Complete |
| 015-01 | 11 | Rock Creek Supplemental Funding | FWP/Landowner | Complete (adds to 020-99) |
| 016-01 | 12 | Shields River Bank Stabilization | DNRC | Complete |
| 017-01 | | Sixmile Creek Diversion Repair | FWP/Landowners | Complete |
| 020-01 | | Teton River Diversion Stabilization | Watershed group | Complete |
| 022-01 | | White Pine Creek Channel Stabilization | Watershed Group | Complete |
| 023-01 | 16 | Non-native Fish Removal | FWP | Complete |
| | | 2001 SPECIAL DROUGHT FUNDING CYCLE | | |
| 024-01 | 17 | 3 | Watershed Group | Complete |
| 025-01 | | Blackfoot River Soil Moisture Meters | Watershed Group | Complete |
| 028-01 | 19 | Locke Creek Irrigation Conversion and Lease | FWP/Landowner | Complete |
| | | 2001 SUMMER FUNDING CYCLE | | |
| 031-01 | | Antelope Creek Riparian Fence | Landowner/FWP | Complete |
| 032-01 | | Antelope Creek riparian fence and off-site water | Landowner/FWP | Complete |
| 034-01 | | Bitterroot River Riparian Fence | Landowner | Complete |
| 035-01 | | Big Otter Creek Corral Relocation | Landowner | Complete |
| 037-01 | | Boulder River Fish Ladder | Trout Unlimited | Complete |
| 039-01 | | Dunham Creek Channel Restoration | FWP | Complete |
| 042-01 | | Nevada Spring Creek Channel Restoration | Landowner/consultant | Complete |
| 049-01 | 27 | - 9 | FWP | Complete |
| 004.00 | 1 | 2002 WINTER FUNDING CYCLE | Landauman/Canaultant | Campulata |
| 001-02 002-02 | | Alderman Spring Creek channel restoration Beaver Creek diversion repair | Landowner/ Consultant FWP | Complete Complete |
| 002-02 003-02 | | Beaver Creek channel restoration | FWP | Complete |
| 003-02 | | Big Timber Creek channel stabilization | Landowner/ Consultant | Complete |
| 005-02 | | Canyon Ferry perch spawning habitat | FWP | Complete |
| 006-02 | | Chicken Creek flume installation | Landowner/FWP | Complete |
| 007-02 | 7 | | State forest | Complete |
| 008-02 | 8 | East Boulder River off-stream livestock water | Watershed Group | Complete |
| 009-02 | | Elk Creek spring corral bypass | Cons. District/ Landowner | Complete |
| 011-02 | | Esp-Chambers Spring Creek off-stream water repair | FWP | Complete |
| 012-02 | 11 | Harvey Creek channel restoration | FWP | Complete |
| 013-02 | | Hauser Reservoir perch spawning habitat | FWP | Complete |
| 014-02 | | Jefferson irrigation overflow fish migration barrier | Trout Unlimited | Complete |
| 015-02 | 14 | Madison Spring Creek channel restoration | Trout Unlimited | Complete |
| 016-02 | | Mathew Bird Creek bank stabilization | Gallatin Land Trust | Complete |
| 021-02 | | Rattlesnake Creek fish ladder | Trout Unlimited | Complete |
| 022-02 | | Rattlesnake Creek fish screens | FWP | Complete |
| 024-02 | | Sappington Spring Creek spawning channel | Trout Unlimited | Complete |
| 027-02 | 19 | Stone Creek channel restoration | Cons. District | Complete |
| 028-02 | | Ninemile Creek riparian fencing | Landowner/ Trout Unlimited | Complete |
| | | 2002 SPECIAL DROUGHT FUNDING CYCLE | | |
| 030-02 | 21 | Jefferson River ditch sealing | Trout Unlimited | Complete |
| | | 2002 SUMMER FUNDING CYCLE | | |
| 033-02 | 22 | Bitterroot River Republican Ditch fish screen | FWP | Complete/ ongoing maintenance (supplemented by 042-2000) |

| FFI# | | PROJECT NUMBER, NAME & YEAR | APPLICANT | EXPECTED YEAR OF COMPLETION |
|------------------|----|--|--|---|
| 034-02 | 23 | Blackfoot River water salvage - stockwater well | Landowner | Complete |
| 035-02 | | Blanchard Creek riparian fence | DNRC | Complete |
| 036-02 | | Cedar Creek water lease | Landowner/FWP | Complete |
| 039-02 | 26 | East Gallatin River bank stabilization | FWP | Complete |
| 040-02 | 27 | German Gulch channel restoration | TU/FWP | Complete (reduced scale) |
| 041-02 | 28 | Locke Creek fish passage | GYC | Complete |
| 042-02 | | Marias River habitat enhancement | Sportsmen group | Complete |
| 043-02 | 30 | Marshall Creek woody debris recruitment | FWP | Complete |
| 045-02 | | Missouri River bank stabilization repair | FWP/Landowner | Complete |
| 047-02 | | Poorman Creek water salvage and diversion repair | TU | Complete (adds to 012-01) |
| 048-02 | 33 | Skalkaho Creek fish screens | FWP | Complete/ ongoing maintenance |
| 050-02 | 34 | R-6 Ponds aeration | FWP | Complete |
| | | 2003 WINTER FUNDING CYCLE | | |
| 002-03 | | Brackett Creek channel stabilization | Landowner/consultant | Complete |
| 003-03 | | Canyon Ferry perch spawning habitat | FWP | Complete |
| 004-03 | | Cottonwood Creek fish passage | FWP | Complete |
| 007-03 | | Dupuyer Creek channel stabilization | Landowner/FWP | Complete |
| 008-03 | 5 | Elkhorn tributaries non-native fish removal | FWP | Complete |
| 009-03 | | Hauser Reservoir perch spawning habitat | FWP | Complete |
| 010-03 | | Laird Creek channel stabilization | Landowner | Complete |
| 012-03 | | Lost Creek channel restoration | FWP | Complete |
| 013-03 | | Marshall Creek fish passage | FWP | Complete |
| 016-03 | | Middle Fork Rock Creek riparian fencing | USFS | Complete |
| 017-03 | | Mill Creek channel restoration | Watershed group/NRCS | Complete |
| 018-03 | | McKee Spring Creek channel restoration | Consultant/Landowner | Complete |
| 019-03 | | Nevada Spring Creek channel restoration | Consultant/Landowner Consultant/Landowner | Complete |
| 020-03 | | Poorman Creek fish passage | | Complete |
| 024-03 | | Skalkaho Creek Hedge canal siphon | FWP | 2009 |
| 025-03 026-03 | 17 | Skalkaho Creek Republican canal siphon South Fork Bull River channel stabilization | Watershed group | Complete |
| 027-03 | 18 | South Fork Judith River fish passage barrier | FWP | Complete (supplemented by 016-06) |
| 028-03 | | Thompson River riparian restoration | Plum Creek Timber | Complete |
| 029-03 | | Upper Willow Creek channel restoration 2003 SPECIAL DROUGHT FUNDING CYCLE | FWP | Complete |
| 030-03 | | Jefferson River ditch sealing | Trout Unlimited | Complete |
| 032-03 | 22 | Sun River ditch sealing | FWP | Complete |
| | | 2003 SUMMER FUNDING CYCLE | | |
| 036-03 | | Clark Fork River riparian fencing | Landowner | Complete |
| 037-03 | 24 | Deep Creek riparian fencing and off site water | FWP/Landowner | Complete |
| 039-03 | | East Fork Yaak River / Solo Joe Creek fish passage and road stabilization | Watershed group | Complete |
| 042-03 | 26 | Lost Creek channel restoration | FWP | Complete |
| 042-03 | | Marshall Creek riparian fencing | FWP/Landowner | Complete |
| 045-03 | | Mill Creek riparian fencing | Land trust | Complete |
| 047-03 | 29 | | Landowner | Complete |
| 048-03 | 30 | North Fork Horse Creek riparian fencing and off site water | Landowner | Complete |

| FFI# | | PROJECT NUMBER, NAME & YEAR | APPLICANT | EXPECTED YEAR OF COMPLETION |
|--------|----|---|----------------------------------|---|
| 051-03 | 31 | Shields River channel stabilization | Conservation district | Complete |
| 053-03 | 32 | Tenmile Creek channel stabilization | County water quality district | Complete |
| | | 2004 WINTER FUNDING CYCLE | | |
| 003-04 | 1 | Canyon Ferry Reservoir perch spawning habitat | FWP | Complete |
| 004-04 | 2 | Chicken Creek riparian fencing and offsite water | Landowner/FWP | Complete |
| 005-04 | 3 | Clear Creek culvert fish passage | FWP | Complete (supplemented by 005-05) |
| 006-04 | 4 | Deep Creek bank stabilization repair | Cons. District | Complete |
| 007-04 | | Deep Creek off channel livestock water | FWP | Complete |
| 008-04 | 6 | Duck Creek culvert fish passage | FWP | Complete |
| 009-04 | | Emigrant Spring Creek channel restoration | FWP/Landowner | Complete |
| 010-04 | | Fishtrap Creek pool habitat enhancement | FWP | Complete |
| 013-04 | 9 | Little Prickly Pear Creek (Sentinel Rock) instream flow enhancement | FWP/Landowner | Complete |
| 014-04 | 10 | Little Prickly Pear Creek (Rocking Z) riparian fencing | FWP/Landowner | 2009 |
| 020-04 | 11 | Mill Creek culvert fish passage supplement | FWP | Complete (adds to 09-01) |
| 021-04 | 12 | Missouri River riparian plantings | FWP | Complete |
| 022-04 | 13 | North Fork Horse Creek fish passage and flow enhancement | Landowner | Complete |
| 023-04 | 14 | Otie Reservoir riparian fencing and offsite water | FWP | Complete |
| 024-04 | 15 | Pattee Creek channel re-naturalization | Montana Trout | Complete |
| 026-04 | | Steel Creek riparian fencing | FWP | Complete |
| 028-04 | 17 | Tiber Reservoir perch spawning habitat | Local angler | Complete |
| 029-04 | 18 | Tiber Reservoir perch spawning habitat | Great Falls Walleye Unlimited | Complete |
| 030-04 | | Tongue River T&Y diversion fish passage | FWP | Complete |
| 031-04 | 20 | Uncle George Creek riparian fencing and offsite water | USFS | Complete |
| 033-04 | | Willow Creek riparian restoration | Bitterroot Land Trust | Complete |
| 034-04 | 22 | Willow Springs Creek spawning habitat enhancement | Trout Unlimited | Complete |
| | | 2004 SPECIAL DROUGHT FUNDING CYCLE | | |
| 035-04 | | Boulder River stock water well 2004 SUMMER FUNDING CYCLE | Trout Unlimited | Complete |
| 037-04 | | Blackfoot River drainage fish screen maintenance | FWP | 2009 |
| 038-04 | | Blackfoot/Clearwater rivers irrigation efficiency | FWP | Complete |
| 041-04 | | Dry Creek diversion replacement for fish passage | FWP | Complete |
| 044-04 | | Missouri River riparian restoration and fencing | Trout Unlimited/FWP | 2009 |
| 045-04 | 28 | North Fork Horse Creek irrigation efficiency and water salvage | Landowner | Complete |
| 046-04 | | Therriault Creek channel restoration | Watershed group | Complete |
| 047-04 | | Tyler Creek riparian fencing | Land trust | Complete |
| 048-04 | 31 | Soda Butte Creek brook trout removal 2005 WINTER FUNDING CYCLE | FWP | Complete |
| 001-05 | 1 | Antelope Creek channel restoration | Consultant/Landowner | Complete |
| 002-05 | | Ashby Creek channel restoration | Land trust/Landowner | Complete |
| 003-05 | 3 | Bad Canyon Creek barrier repair | FWP | Complete |
| 004-05 | 4 | Big Hole River fish ladders | FWP | Complete |

| FFI# | | PROJECT NUMBER, NAME & YEAR | APPLICANT | EXPECTED YEAR OF COMPLETION |
|------------------|----|---|---------------------------|---|
| 005-05 | 5 | Clear Creek fish passage supplemental funding | FWP | Complete (Supplemented by 005-04) |
| 006-05 | 6 | Hamilton Slough spawning habitat enhancement | TU/Landowner | Complete |
| 007-05 | 7 | Jack Creek channel restoration | Consultant/Landowner | 2009 |
| 008-05 | | LaMarche Creek pool enhancement | FWP | Complete |
| 009-05 | | LaValle Creek riparian fencing | Landowner | 2009 |
| 010-05 012-05 | | Little Blackfoot River bank stabilization | Landowner | Complete Complete |
| 012-05 | | Nelson/Dana spring creek channel restoration Parson's slough spawning habitat enhancement | Landowners | Complete |
| 013-05 | | Pilgrim Creek channel restoration | Watershed group | Complete |
| 016-05 | | Region 1 Lakes bass habitat structures | Bass club | Complete |
| 017-05 | | Region 6 ponds aerator maintenance | FWP | Complete |
| 018-05 | | Telegraph Creek riparian and channel restoration | Landowner/Consultant | Complete |
| 019-05 | | Thompson River riparian enhancement | Plum Creek Timber | Complete |
| 020-05 | | Threemile Creek channel stabilization | Landowner/Consultant | Complete |
| 021-05 | 19 | Tiber Reservoir perch spawning habitat | WU | Complete |
| 022-05 | | Willow Creek channel restoration | Landowner | Complete |
| 023-05 | 21 | Yellowstone tributaries fish screens | FWP | Complete |
| | | 2005 SPECIAL DROUGHT FUNDING CYCLE | No applications submitted | |
| | | 2005 SUMMER FUNDING CYCLE | | |
| 024-05 | 22 | Arrastra Creek culvert replacement | TU | Complete |
| 025-05 | | | Landowner | Complete |
| 026-05 | | Darnutzer Slough channel restoration | Landowner | Complete |
| 030-05 | | Jacobsen Spring Creek channel restoration | TU TU | Complete |
| 031-05 | | Kleinschmidt Creek channel and riparian restoration | | Complete |
| 032-05 | | Magpie Creek fish passage | FWP | Complete |
| 033-05 | 28 | Piney Creek pool enhancement | FWP | Complete |
| 000.00 | | 2006 WINTER FUNDING CYCLE | TU | Commission |
| 002-06 003-06 | 1 | Cottonwood Creek culvert replacement | TU TU | Complete |
| 005-06 | | Eustache Creek channel restoration Little Belt Creek riparian fencing | FWP/Landowner | Complete 2009 |
| 006-06 | | Little Prickly Pear Creek irrigation efficiency | Landowner | Complete |
| 010-06 | | Missouri River riparian enhancement | FWP | Complete |
| 013-06 | | Rock Creek channel restoration | FWP | Complete |
| 014-06 | 7 | Sage Creek native fish barrier | FWP | 2009 |
| 015-06 | 8 | Salmon/Rock creeks riparian restoration | Land Trust | Complete |
| 016-06 | 9 | South Fork Judith River fish passage barrier | FWP | Complete |
| | | supplement | | (supplement to 027-03) |
| 017-06 | | Teton River bank stablilization | FWP | Complete |
| 019-06 | 11 | Upper Willow Creek riparian fencing | Land Trust | 2009 |
| 020-06 | 12 | Yellowstone tributaries fish screens supplement | FWP | 2009 |
| | | 2006 SUMMER FUNDING CYCLE | | |
| 021-06 | | Beavertail and Frenchtown ponds woody debris | FWP | Complete |
| 025-06 | | Box Elder Creek channel restoration | Landowner/consultant | 2009 |
| 026-06 | | Butler Creek riparian fencing | Landowner | 2009 |
| 027-06 | | Crooked Creek fish barrier | FWP | Complete |
| 029-06 | | Elk Creek bank stabilization and riparian enhancement | Landowner/FWP | 2009 |
| 030-06 | 18 | Fish Creek channel restoration | TU | Complete |
| 031-06 | | Fishtail Creek corral relocation | Stock association | 2009 |
| 032-06 | 20 | Meadow Creek culvert to bridge conversion | USFS | Complete |
| 033-06 | 21 | Midas Creek culvert replacement | Montana Trout | Complete |
| 034-06 | | Ninemile Creek fish screen | Landowner/NRCS | 2009 |

| FI# | | PROJECT NUMBER, NAME & YEAR | APPLICANT | EXPECTED YEAR OF COMPLETION |
|----------------------------|----|--|------------------------|-----------------------------------|
| 036-06 | 23 | Poorman Creek culvert to bridge conversion | TU | Complete |
| 037-06 | 24 | Ruby River/Lazyman Creek bank stabilization and riparian enhancement | Watershed group | Complete |
| 039-06 | 25 | Skalkaho Creek Hedge siphon supplement | FWP | 2009 |
| 040-06 | 26 | Skalkaho Creek Republican siphon supplement | FWP | 2009 |
| 041-06 | 27 | Threemile Creek channel and riparian restoration | Watershed group | 2008 |
| 042-06 | | Trail Creek channel restoration | Consultant | 2008 |
| 044-06 | | Tiber Reservoir xmas tree perch habitat | FWP | Complete |
| 045-06 | 30 | Wheelbarrow Creek bank stabilization and riparian restoration | Watershed group | Complete |
| 046-06 | 31 | Volney Creek corral relocation | Landowner/Stock Assoc. | 2009 |
| | | 2007 WINTER FUNDING CYCLE | | |
| 001-07 | | 9 | USFWS | Complete |
| 002-07 | | Big Hole River riparian fencing | FWP | Complete |
| 003-07 | | Big Hole River stockwater wells | USFWS | Complete |
| 004-07 | | Blacktail Creek flood mitigation | Beaverhead County | 2009 |
| 005-07 | | Collar Gulch channel stabilization | FWP | Complete |
| 006-07 | | Dick Creek fish screen | TU | Complete |
| 007-07 | | Goose Creek brook trout removal | FWP | Complete |
| 008-07 | | Governor Creek culvert to bridge conversion | USFWS | 2009 |
| 009-07 | 9 | Graves Creek habitat & riparian enhancement | Watershed group | 2009 |
| 010-07 | 10 | Jacobsen Spring Creek channel restoration | TU | Complete |
| 011-07 | | Lake Creek fish barrier | FWP | 2009 |
| 012-07 | 12 | Lincoln Spring Creek channel restoration | TU | Complete |
| 013-07 | | Little Blackfoot River enhancement | Conservation district | 2009 |
| 014-07 | 14 | Lolo Creek tributaries culvert replacements | Montana Trout | 2009 |
| 016-07 | | Poorman Creek culvert to bridge conversion | TU | 2009 |
| 017-07 | | Praine Creek riparian fencing and culvert replace | DNRC | Complete |
| 018-07 | | South Fork Ross Creek habitat enhancement | Landowner | Complete |
| 019-07 | | Spring Creek culvert replacement | Conservation district | Complete |
| 021-07 | | Theil Creek fish barrier | FWP | Complete |
| 022-07 023-07 | | Thompson Creek riparian fencing Yellowstone tribs. screens & ladder supplement | MSU FWP | Complete 2009 |
| | | 2007 SUMMER FUNDING CYCLE | | |
| 026-07 | | Big Hole River Harrington riparian fencing | FWP | 2009 |
| 027-07 | | Big Hole River Huntley diversion restoration | FWP | 2009 |
| 028-07 | | Big Hole River Christiansen riparian fencing | FWP | Complete |
| 029-07 | | Cottonwood Creek riparian fencing | TU | 2009 |
| 030-07 | | Fish Creek Klos channel restoration | TU | Complete |
| 031-07 | | Lamarche Creek stockwater well | FWP | 2009 |
| 032-07 | | Murphy Spring Creek fish screen | TU | Complete |
| 033-07 | | Rock Creek pool enhancement | Landowner | 2009 |
| 034-07 | | Rock Creek ford to culvert conversion | TU | Complete |
| 035-07 | | Rock/Big Lake creeks fish ladders | FWP | 2009 |
| 036-07 | | SF Big Swamp Creek channel restoration | USFWS | Complete |
| 037-07 | | Swamp Creek riparian fencing | FWP Watershed group | 2009 |
| 038-07 | | Threemile Creek channel stabilization | Watershed group FWP | 2009 |
| 039-07 042-07 | | Tiber Reservoir perch habitat Whites Gulch fish barrier | FWP | Complete 2009 |
| 042-07 | 30 | 2008 WINTER FUNDING CYCLE | VVF | 2009 |
| 001-08 | 1 | | TU | 2009 |
| | | Brackett Creek bank stabilization | FWP | 2009 |
| ()()2-N× | | | FWP | |
| 002-08 | 3 | Cedar Creek instream water right nurchase | IFVP | (.nmniere |
| 002-08 003-08 004-08 | | Cedar Creek instream water right purchase Cottonwood Creek diversion improvement | FWP | Complete 2009 |

| FFI# | | PROJECT NUMBER, NAME & YEAR | APPLICANT | EXPECTED YEAR OF COMPLETION |
|--------|----|---|-----------------|-----------------------------------|
| 006-08 | 6 | East Fk Bull River channel stabilization | Watershed group | 2009 |
| 007-08 | 7 | East Fk Rock Creek riparian fencing | Land Trust | 2009 |
| 008-08 | 8 | Elk creek riparian fence and off-site water | TU | 2009 |
| 009-08 | | Enders Spring Creek channel restoration | TU | 2009 |
| 010-08 | 10 | Gold Creek irrigation efficiency | Watershed group | 2008 |
| 012-08 | 11 | Locke Creek fish passage | FWP | 2009 |
| 013-08 | 12 | Meadow Creek culvert to bridge conversion | USFS | 2008 |
| 014-08 | 13 | Moose/Swamp creeks off-stream water | USFWS | 2009 |
| 015-08 | 14 | Morrell Creek fish passage and screens | TU | 2009 |
| 016-08 | 15 | North FK Highwood Creek fish barrier | FWP | 2009 |
| 017-08 | 16 | Prickly Pear Creek instream flow enhancement | Water Trust | Complete |
| 018-08 | 17 | Thompson River riparian enhancement | Consultant | Complete |
| 019-08 | 18 | York Gulch riparian fence & irrigation efficiency | USFWS | 2008 |
| | | 2008 SUMMER FUNDING CYCLE | | |
| 020-08 | 19 | Beaver Creek culvert to bridge conversion | FWP | 2009 |
| 021-08 | 20 | Cramer Creek channel restoration | Landowner | 2009 |
| 022-08 | 21 | Fish Creek (Hanson) channel restoration | TU | 2009 |
| 023-08 | 22 | Deer Creek culvert replacement | FWP | 2009 |
| 024-08 | 23 | North Fk Smith River riparian fencing | FWP | 2009 |
| 025-08 | 24 | Snowbank Creek diversion modification | TU | 2009 |
| 028-08 | 25 | Wheelbarrow Creek livestock water gaps | Landowner | 2009 |
| 029-08 | 26 | Whites Gulch fish barrier supplement | FWP | 2009 |

TABLE 4. Future Fisheries Improvement Program expenditures and balances by Project and Funding source for the Report Period November 1, 2006 through Ocotber 31, 2008. Projects highlighted in bold are projects eligible for HB647 (RIT) funding because they restore habitat for bull trout and/or cutthroat trout.

| | 1 | T | 1 | | 1 | 1 | | 1 | | | | | 1 | |
|-----------|-----------|--|-----------|-----------|----------|-----------|-----------|-----------|--------------|--------------|--------------|-------|--------------|--|
| | | | | | | | | | | | | | TOTAL | i |
| | | | 2003 RIT | 2005 RIT | 2007 RIT | 1999 RR | 2001 RR | 2003 RR | 1999 Gen Lic | 2001 Gen Lic | 2003 Gen Lic | HB647 | EXPENDITURES | BALANCE OF |
| | | | 02022 | 02022 | 02022 | 02149 | 02149 | 02149 | 02409 | 02409 | 02409 | 02410 | FOR REPORT | COMMITTED |
| Proj Id | Status | Project Name | EI131 | EI150 | El170 | EI90 | EI115 | EI131 | EI90 | EI115 | El31 | 380I1 | PERIOD | FUNDS |
| 027-1998 | Ongoing | Big Creek Flow Enhancement | | | | 16,000.00 | | | | | | | 16,000.00 | 24,063.00 |
| 033-2002 | Ongoing | Bitterroot River | | | | | | | | | | | 0.00 | 12,274.00 |
| 040-2002 | Complete | German Gulch Channel Restoration | | 15,000.00 | | | | | | | | | 15,000.00 | ĺ |
| 045-2002 | Complete | Missouri River Bank Stabilization Repair | | | | | | 7,715.00 | | | | | 7,715.00 | ĺ |
| 048-2002 | Ongoing | Skalkaho Creek Fish Screens | | 3,168.65 | | | | | | | | | 3,168.65 | 44,322.35 |
| 018-2003 | Complete | McKee Spring Cr Channel Restoration | | | | 25,000.00 | | | | | | | 25,000.00 | i |
| 024-2003 | Ongoing | Skalkaho Cr. Hedge Canal Siphon | 81,785.70 | | | | | | | | | | 81,785.70 | 38,652.30 |
| 025-2003 | Ongoing | Skalkaho Cr. Republican Canal Siphon | 79,613.55 | | | | | | | | | | 79,613.55 | 24,785.45 |
| 027-2003 | Complete | S. Fk Judith River fish pasage barrier | 270.58 | | | | | | | | | | 270.58 | [|
| 034-2003* | Cancelled | Boulder River Fish Screen | | | | | | | -40,000.00 | | | | -40,000.00 | |
| 037-2003 | Complete | Deep Creek Riparian fence | | | | 3,000.00 | | | | | | | 3,000.00 | |
| 047-2003 | Complete | North Fridley Creek Fish Passage | 1,000.00 | | | · | | | | | | | 1,000.00 | |
| 007-2004 | Complete | Deep Creek off channel livestock water | | | | | | 3,250.00 | | | | | 3,250.00 | |
| 014-2004 | Ongoing | Little Prickly Pear riparian fencing | | | | 12,221.59 | | | | | | | 12,221.59 | 4,175.41 |
| 033-2004 | Complete | Willow Creek riparian restoration | | | | 122.84 | | | | 1 | † † | | 122.84 | ., |
| 035-2004 | Complete | Boulder River stock water well | | | | 32,052.68 | | | | 1 | | | 32,052.68 | |
| 037-2004 | Ongoing | Blackfoot River drainage fish screen | | | | 02,002.00 | | | | | 1 | | 0.00 | 9,497.00 |
| 044-2004 | Ongoing | Missouri River riparian restoration | | | | 11,192.22 | | | | | | | 11,192.22 | |
| 002-2005 | Complete | Ashby Creek Channel Restoration | 5,000.00 | | | 11,102.22 | | | | | - | | 5,000.00 | 070.00 |
| 007-2005 | Pending | Jack Creek channel restoration | 3,000.00 | | | | | | | 1 | + + | | 0.00 | 20,000.00 |
| 007-2005 | Ongoing | LaValle Creek Riparian fencing | | | | | | | | 1 | + + | | 0.00 | 6,176.00 |
| 012-2005 | Complete | Nelson/Dana Spring creek channel restoration | | | | | | | 32,398.00 | | 2,643.75 | | 35,041.75 | |
| 012-2005 | Complete | Parson's Slough spawning habitat enhancement | | | | 39,940.00 | | | 32,396.00 | | 2,043.75 | | 39,940.00 | |
| 013-2005 | · · | | | 16,420.00 | | 39,940.00 | | | | | - | | 16,420.00 | |
| | Complete | Pilgrim Creek Channel restoration | | 16,420.00 | | | | | 0.007.00 | | - | | | |
| 016-2005 | Complete | Region 1 Bass Habitat structures | | | | | | | 2,067.00 | | - | | 2,067.00 | <u> </u> |
| 017-2005 | Complete | R-6 Pond Aerator maintenance | | | | 1,023.41 | | | | | + + | | 1,023.41 | |
| 018-2005 | Complete | Telegraph Creek riparian & channel restoration | | | | 7,867.50 | | | | | 1 | | 7,867.50 | |
| 023-2005 | Complete | Yellowstone Tributaries fish screens | | 38,095.87 | | | | | | | 1 | | 38,095.87 | |
| 030-2005 | Complete | Jacobsen Spring Cr channel restoration | | 39,451.50 | | | | | | | | | 39,451.50 | |
| 031-2005 | Complete | Kleinschmidt Cr channel & riparian restoration | | 7,780.00 | | | | | | | | | 7,780.00 | |
| 002-2006 | Complete | Cottonwood Creek culvert replacement | | 15,000.00 | | | | | | | | | 15,000.00 | |
| 003-2006 | Complete | Eustache Creek channel restoration | | 8,255.06 | | | | | | | - | | 8,255.06 | |
| 005-2006 | Pending | Little Belt Creek riparian fencing | | | | | | | | | - | | 0.00 | 10,963.00 |
| 013-2006 | Complete | Rock Creek channel restoration | | | | | 99,000.00 | | | | | | 99,000.00 | ! |
| 014-2006 | Pending | Sage Creek native fish barrier | | | | | | | | ļ | ļ | | 0.00 | 8,000.00 |
| 015-2006 | Complete | Salmon,Dry & Rock Cr. riparian restoration | | 15,000.00 | | | | | | ļ | ļ | | 15,000.00 | ļ |
| 016-2006 | Complete | S. Fk. Judith River fish passage barrier | | 22,174.74 | | | | | | | | | 22,174.74 | 1 |
| 019-2006 | Ongoing | Upper Willow Crk riparian fencing | | 3,525.20 | | | | | | | | | 3,525.20 | 3,474.80 |
| 020-2006 | Ongoing | Several Yellowstone tributaries fish screens | | 11,518.00 | | | | | | | | | 11,518.00 | 982.00 |
| 021-2006 | Complete | Beavertail & Frenchtown Ponds woody debris | | | | | | 614.16 | | | | | 614.16 | ļ |
| 025-2006 | Ongoing | Box Elder Creek channel restoration | | | | 21,553.76 | | | | | | | 21,553.76 | 2,311.24 |
| 026-2006 | Pending | Butler Creek riparian fence | | | | | | | | | | | 0.00 | 3,694.00 |
| 027-2006 | Complete | Crooked Creek fish barrier | | 85,000.00 | | | | | | | | | 85,000.00 | <u> </u> |
| 029-2006 | Ongoing | Elk Creek channel stabilization | | 7,959.28 | | | | | | | | | 7,959.28 | 19,140.72 |
| 030-2006 | Complete | Fish Creek channel restoration | | - | | | | | 64,123.00 | | | | 64,123.00 | 1 |
| 031-2006 | Pending | Fishtail Creek corral relocation | | | | | | | | | | | 0.00 | 2,000.00 |
| 032-2006 | Complete | Meadow Creek bridge | | 15,000.00 | | | | | | | | | 15,000.00 | 1 |
| 033-2006 | Complete | Midas Creek culvert replacement | 10,166.00 | | | | | | | | 1 | | 10,166.00 | 1 |
| 034-2006 | Pending | Ninemile Creek fish screen | | | | | | | | | | | 0.00 | 7,908.00 |
| 036-2006 | Complete | Poorman Creek bridge | | 35,000.00 | | | | | | | | | 35,000.00 | ſ |
| 037-2006 | Complete | Ruby River channel enhancement | | , | | | 722.50 | 31,688.51 | 55,428.99 | 1 | † † | | 87.840.00 | - |
| 039-2006 | Pending | Skalkaho Creek/Hedge siphon | | | | | ,00 | 2.,000.01 | 23, .20.00 | 1 | | | 0.00 | 68,646.00 |

| | 1 | T | | | | | ı | 1 | ı | 1 | 1 | | | т п |
|----------|--------------|---|----------|-----------|----------|-----------|-----------|--|--------------|--------------|--------------|--------|--------------|---------------------------------------|
| | | | 2002 DIT | 2005 DIT | 0007 DIT | 4000 DD | 0004 BB | 2002 DD | 4000 C Li- | 2004 Car Lia | 2002 C Li- | LIDC47 | TOTAL | DALANCE OF |
| | | | 2003 RIT | 2005 RIT | 2007 RIT | 1999 RR | 2001 RR | 2003 RR | 1999 Gen Lic | 2001 Gen Lic | 2003 Gen Lic | HB647 | EXPENDITURES | |
| | | | 02022 | 02022 | 02022 | 02149 | 02149 | 02149 | 02409 | 02409 | 02409 | 02410 | FOR REPORT | COMMITTED |
| Proj Id | Status | Project Name | EI131 | EI150 | El170 | EI90 | EI115 | EI131 | EI90 | EI115 | El31 | 38011 | PERIOD | FUNDS |
| 040-2006 | Pending | Skalkaho Creek/Republican siphon | + | | | | | | | | | | 0.00 | |
| 041-2006 | Pending | Threemile Creek channel restoration | + | | | | | | | | | | 0.00 | 11,188.00 |
| 042-2006 | Ongoing | Trail Creek/Yellowstone channel restoration | | 66,567.00 | | | | | | | | | 66,567.00 | |
| 044-2006 | Complete | Tiber Reservoir perch habitat | + | | | 2,000.00 | | | | | | | 2,000.00 | |
| 045-2006 | Complete | Upper Wheelbarrow Cr. Bank stabilization | + | | | 11,565.84 | 19,426.16 | | | | | | 30,992.00 | |
| 046-2006 | Ongoing | Volney Creek corral relocation | | | | | 4,217.15 | 12,798.82 | | | | | 17,015.97 | |
| 001-2007 | Complete | Big Hole Riperian restoration | | | | 12,500.00 | | | | | | | 12,500.00 | |
| 002-2007 | Complete | Big Hole River riparian fencing | | | | 31,353.00 | | | | | | | 31,353.00 | |
| 003-2007 | Complete | Big Hole Stockwater well | | | | 16,000.00 | | | | | | | 16,000.00 | |
| 004-2007 | Pending | Blacktail Crk Flood mitigation | | | | | | | | | | | 0.00 | |
| 005-2007 | Complete | Collar Gulch channel stabilization | | 19,783.00 | | | | | | | | | 19,783.00 | |
| 006-2007 | Complete | Dick Creek fish screen | | | | 8,271.76 | | | 2,744.24 | | | | 11,016.00 | 1 |
| 007-2007 | Complete | Goose Creek Brook trout removal | | 42,498.61 | | | | | | | | | 42,498.61 | |
| 008-2007 | Pending | Governor Creek bridge | | | | | | | | | | | 0.00 | 150,000.00 |
| 009-2007 | Pending | Graves Creek habitat enhancement | | | | | | | | | | | 0.00 | |
| 010-2007 | Complete | Jacobsen Spring Cr channel restoration | | | | | | | 24,025.00 | | | | 24,025.00 | |
| 011-2007 | Pending | Lake Creek fish barrier | | | | | | | | | | | 0.00 | |
| 012-2007 | Complete | Lincoln Spring Cr channel restoration | | | | | | | | 52,000.00 | | | 52,000.00 | j |
| 013-2007 | Pending | Little Blackfoot habitat enhancement | | | | | | | | | | | 0.00 | 24,450.00 |
| 014-2007 | Pending | Lolo Creek trib. culvert replacements | | | | | | | | | | | 0.00 | 45,000.00 |
| 016-2007 | Pending | Poorman Creek Bridge | | | | | | | | | | | 0.00 | 20,000.00 |
| 017-2007 | Complete | Praine Creek riparian fencing | | | | | | | | 22,946.00 | | | 22,946.00 |) |
| 018-2007 | Complete | S. Fork Ross Cr. habitat enhancement | | | | | | | | 20,000.00 | | | 20,000.00 | - |
| 019-2007 | Complete | Spring Creek culvert replacment | | | | 14,722.00 | | | | | | | 14,722.00 |) |
| 021-2007 | Complete | Theil Creek fish barrier | | 15,562.07 | | | | | | | | | 15,562.07 | 1 |
| 022-2007 | Complete | Thompson Creek riparian fencing | | | | | | | 971.74 | 2,469.06 | | | 3,440.80 |) |
| 023-2007 | Pending | Yellowstne Trib fish screen | | | | | | | | | | | 0.00 | 28,277.00 |
| 026-2007 | Pending | Big Hole Harrington riparian fencing | | | | | | | | | | | 0.00 | 34,160.00 |
| 027-2007 | Pending | Big Hole Huntley diversion restoration | | | | | | | | | | | 0.00 | 8,000.00 |
| 028-2007 | Complete | Big Hole Christianson riparian fencing | | | | | | | 15,680.00 | | | | 15,680.00 |) |
| 029-2007 | Pending | Cottonwood Creek riparian fencing | | | | | | | | | | | 0.00 | 12,800.00 |
| 030-2007 | Complete | Fish Creek Klos channel restoration | | | | | | | | 35,471.00 | | | 35,471.00 |) |
| 031-2007 | Pending | Lamarche Creek stockwater | | | | | | | | | | | 0.00 | 6,895.00 |
| 032-2007 | Complete | Murphy Spring Crk fish screen | | | | | | | 30,579.00 | | | | 30,579.00 |) |
| 033-2007 | Pending | Rock Creek pool enhancement | | | 1,142.48 | | | | | | | | 1,142.48 | 28,857.52 |
| 034-2007 | Complete | Rock Creek culvert | 6,400.00 | | | | | | | | | | 6,400.00 | |
| 035-2007 | Ongoing | Rock & Big Lake Cr fish ladder | | | | | | | 5,230.00 | | | | 5,230.00 | 1,576.00 |
| 036-2007 | Complete | SF Big Swamp Crk channel restoration | | | | | | | 24,842.50 | | | | 24,842.50 | |
| 037-2007 | Pending | Swamp Creek riparian fence | | | | | | | | | | | 0.00 | |
| 038-2007 | Pending | Threemile Crk bank stabilization | | | | | | | | | | | 0.00 | |
| 039-2007 | Complete | Tiber Resrvoir perch habitat | | | | | | | 2,000.00 | | | | 2,000.00 | |
| 042-2007 | Pending | Whites Gulch fish barrier | | | | | | | | | | | 0.00 | |
| 001-2008 | Pending | Blackfoot River fencing | | | | | | | | | | | 0.00 | |
| 002-2008 | Pending | Brackett Creek bank stabilization | | | | | | | | | | | 0.00 | |
| 003-2008 | Complete | Cedar Crk instream flow | | 37,500.00 | | | | | | | | | 37,500.00 | |
| 004-2008 | Pending | Cottonwood Crk diversion modification | | | | | | | | | | | 0.00 | |
| 005-2008 | Pending | Dunham Crk riparian enhancement | | | | | | | | | | | 0.00 | |
| 006-2008 | Ongoing | E. Fk Bull River channel stabilization | | 8,800.00 | | | | | | | 1 | | 8,800.00 | |
| 007-2008 | Pending | E. Fk Rock Crk riparian fence | | 3,222.00 | | | | | | | | | 0.00 | · · · · · · · · · · · · · · · · · · · |
| 008-2008 | Pending | Elk Crk riparian fence | 1 | | | | | İ | | İ | | | 0.00 | |
| 009-2008 | Pending | Enders Spring Crk channel restoration | 1 | | | | | | | 1 | 1 | | 0.00 | |
| 010-2008 | Pending | Gold Crk irrigation efficiency | 1 | | | | | | | | | | 0.00 | |
| 012-2008 | Pending | Locke Crk fish passage | 1 | | | | | | | 1 | 1 | | 0.00 | |
| 013-2008 | Pending | Meadow Crk culvert to bridge | 1 | | | | | | | 1 | 1 | | 0.00 | |
| 014-2008 | Pending | Moose/Swamp Crks off stream water | 1 | | | | | 1 | | 1 | 1 | | 0.00 | |
| 2000 | 1. 3.1.u.n.y | manage of the on or or or or or or or or or or or or or | | | | | <u> </u> | <u>. </u> | <u> </u> | | | | 0.00 | 0,020.00 |

| | | | l l | | | I | | | | | | | TOTAL | |
|-----------------|----------|--|------------|------------|----------|------------|------------|-----------|--------------|--------------|--------------|------------|--------------|--------------|
| | | | 2003 RIT | 2005 RIT | 2007 RIT | 1999 RR | 2001 RR | 2003 RR | 1999 Gen Lic | 2001 Gen Lic | 2003 Gen Lic | HB647 | EXPENDITURES | BALANCE OF |
| | | | 02022 | 02022 | 02022 | 02149 | 02149 | 02149 | 02409 | 02409 | 02409 | 02410 | FOR REPORT | COMMITTED |
| Proj ld | Status | Project Name | EI131 | EI150 | EI170 | EI90 | EI115 | EI131 | EI90 | EI115 | El31 | 38011 | PERIOD | FUNDS |
| 015-2008 | Ongoing | Morrell Crk fish passage and screens | 4,589.00 | 21100 | LITTO | 2100 | EIIIO | 21101 | LIGO | LITTO | Lioi | 00011 | 4,589.00 | 5,411.00 |
| 016-2008 | Pending | N Frk Highwood Cr fish barrier | 1,000.00 | | | | | | | | | | 0.00 | 68,000.00 |
| 017-2008 | Complete | Prickly Pear Crk flow enhancement | | | | | | | | 1,490.00 | | | 1,490,00 | 00,000.00 |
| 018-2008 | Complete | Thompson River riparian enhancement | | 6,825.00 | | | | | | 1,100.00 | | | 6,825.00 | |
| 019-2008 | Pending | York Gulch riparian fence | | 0,020.00 | | | | | | | | | 0.00 | 34,000.00 |
| 020-2008 | Pending | Beaver Creek culvert to bridge | | | | | | | | | | | | 22,047.00 |
| 021-2008 | Pending | W Fk Cramer Creek channel restoration | | | | | | | | | | | | 7,912.00 |
| 022-2008 | Pending | Fish Creek Hanson channel restoration | | | | | | | | | | | | 60,000,00 |
| 023-2008 | Pending | Deer Creek culvert replacement | | | | | | | | | | | | 24,885.00 |
| 024-2008 | Pending | Smith River riparian fencing | | | | | | | | | | | | 23,500.00 |
| 025-2008 | Pending | Snowbank Creek fish passage | | | | | | | | | | | | 28,045.00 |
| 028-2008 | Pending | Wheelbarrow Creek livestock water gaps | | | | | | | | | | | | 4,645.00 |
| 029-2008 | Pending | Whites Gulch fish barrier supplement | | | | | | | | | | | | 6,162.00 |
| TOTAL | | | 188,824.83 | 535,883.98 | 1,142.48 | 266,386.60 | 123,365.81 | 56,066.49 | 220,089.47 | 134,376.06 | 2,643.75 | | 1,528,779.47 | 1,534,640.45 |
| | | | | | | | | | | | | | | |
| 73505** | | | | | | | | | -37,108.75 | | | | -37,108.75 | |
| 73848*** | | | -21,332.50 | | | | | | | | | | -21,332.50 | |
| | | | | | | | | | | | | | | |
| 73642 | | R2 | 11,393.50 | | | | | | | | | | 11,393.50 | |
| 73643 | | R3 | 574.04 | | | | | | | | | | 574.04 | |
| 73644 | | R4 | 1,243.98 | | | | | | | | | | 1,243.98 | |
| 73645 | | R5 | 14,686.75 | | | | | | | | | | 14,686.75 | |
| Total Operation | ns | | 27,898.27 | | | | | | | | | | 27,898.27 | |
| | | | | | | | | | | | | | | |
| Cat & Dog | | 38642, 38645, 38646, 38647, 38651 | | | | | | | | | | 103,989.67 | 103,989.67 | |
| | | | | | | | | | | | | | | |
| GRAND TOTA | L | | 195,390.60 | 535,883.98 | 1,142.48 | 266,386.60 | 123,365.81 | 56,066.49 | 182,980.72 | 134,376.06 | 2,643.75 | 103,989.67 | 1,602,226.16 | |
| | · | | | | | | | | | - | - | | | 1 |
| | | Nov - FYE 07 | 3,565.41 | 132,644.29 | | 122,072.88 | 118,426.16 | 30,319.98 | (2,643.75) | 73,012.47 | 2,643.75 | 43,173.61 | 523,214.80 | |
| | | FY08 | 181,439.62 | 384,089.49 | 1,142.48 | 144,313.72 | 4,939.65 | | 225,624.47 | 39,873.59 | İ | 54,094.58 | 1,035,517.60 | |
| | | FY09 through Oct | 10,385.57 | 19,150.20 | | | | 25,746.51 | (40,000.00) | 21,490.00 | | 6,721.48 | 43,493.76 | |
| | | | 195,390.60 | 535,883.98 | 1,142.48 | 266,386.60 | 123,365.81 | 56,066.49 | 182,980.72 | 134,376.06 | 2,643.75 | 103,989.67 | 1,602,226.16 | |

^{*}Refund for cancelled project

^{**} Charges in this org were moved to the correct FFI projects
07BGT64 moved expenditures made in July 2006 to FFI0122005 and FFI0162005

^{***} Charges were moved to the correct RIT project
07BGT41 moved exp made in July 2006 to RIT0302005

Project Descriptions – 2007

(italicized projects receive funding from HB647 because they restore habitat for bull trout and/or cutthroat trout)

- 1. Big Hole River Riparian Restoration. The Big Hole River (Beaverhead County) is undergoing intensive conservation efforts to restore habitat for the last remaining population of fluvial arctic grayling in the lower 48 states. This project involved enhancing streamside willow communities along the main-stem Big Hole as it flows through property owned by Erb Livestock Inc. The project area is located immediately upstream of the Wisdom bridge. Containerized stock originating from Big Hole willow cuttings was used in this effort to treat about 7 miles of riverbank. Completed.
- 2. Big Hole River Riparian Fencing. The Big Hole River (Beaverhead County) supports the last remaining population of fluvial arctic grayling in the lower 48 states. This project involved riparian fencing along 2.7 miles of the Big Hole and 0.5 miles of Bryant Creek, off-stream water development, and installation of water measuring devices to improve management of diversions. Completed.
- 3. Big Hole River Stock Water Wells. The importance of the Big Hole River (Beaverhead County) to fluvial arctic grayling is described above. Dewatering during the late summer months is perhaps the most important factor limiting fish populations in the river. This project involved replacement of late season stockwatering from ditches, located on tributaries to the Big Hole, with wells that remain operational year-round. These projects eliminated the need to divert water for cattle late into the fall and improved stream flow on 5 miles of Fish Trap Creek, 2.5 miles of Berry Creek, and 1.2 miles of Deep Creek. Completed.
- 4. Blacktail Deer Creek Enhancement. Blacktail Deer Creek (Beaverhead County) supports a mixed salmonid population. Portions of the stream that flow through the city limits of Dillon have been impacted by installation of undersized culverts. This project will replace two undersized culverts with free span bridges that will increase flood capacity, re-establish stream gradient, and eliminate the typical problems associated with channel constrictions. Approximately 2,200 ft of steam will benefit. Pending.
- 5. Collar Gulch Channel Restoration. Collar Gulch (Fergus County) supports an important isolated population of westslope cutthroat trout. The gulch was historically mined and a remnant crib diversion dam was beginning to fail. Failure of this diversion would have resulted in formation of a headcut that would have deteriorated habitat for this important population. This project involved relocating the reach of stream that flowed over the dam and construction of six step pools to stabilize the grade. Completed.

- **6. Dick Creek Fish Screen.** Dick Creek (Powell County) is a highly important tributary to the Blackfoot River that supports small numbers of genetically pure westslope cutthroat trout. An unregulated irrigation ditch, located five miles upstream from the mouth, entrained cutthroat as well as other fishes. This project involved installation of a fish screen and headgate on the ditch. **Completed.**
- **7.** Goose Creek Non-Native Removal. Goose Creek (Park County) and surrounding lakes support important populations of Yellowstone cutthroat trout. This project involved chemical treatment of about 6 miles of Goose Creek as well as three surrounding lakes to eliminate competition from brook trout. **Completed.**
- **8.** Governor Creek Fish Passage Enhancement. Governor Creek (Beaverhead County) is a third order tributary to the upper Big Hole River. Undersized twin culverts are presently a partial barrier to grayling passage during the spawning season. This project would replace the twin culverts with a concrete bridge and open up 15 miles of Governor Creek to grayling spawning. **Pending.**
- **9.** *Graves Creek Channel Enhancement.* Graves Creek (Sanders County) has been identified as an important bull trout stream and also supports westslope cutthroat trout. Portions of the channel have been degraded due to past logging practices and flooding. This project would restore selected reaches of the stream. Treatments include repairing an eroding terrace, and installing woody debris jams to increase pool habitat and channel complexity. **Pending.**
- 10. Jacobsen Spring Creek Channel Restoration. Jacobsen Spring Creek (Powell County) is an important tributary to the North Fork of the Blackfoot River. The headwater reach became over-widened, shallow and sediment laden due to previous grazing practices. This project involved reconstruction of about 1 mile of stream and complements an earlier project completed just downstream. Treatments included narrowing and deepening the channel, increasing channel sinuosity, and placement of sod mats on stream banks and woody debris in the channel. Grazing of streamside areas will be managed to protect the investment in restoration. Completed.
- **11.** *Lake Creek Non-Native Fish Barrier*. Lake Creek (Meagher County), a tributary to the Smith River, presently supports a non-native fish assemblage. This project involves construction of a gabion barrier on Lake Creek, removal of all fishes presently in the drainage, which includes Crater Lake, and reintroduction of native westslope cutthroat trout. The project will increase the present range of this important native fish. **Pending.**
- **12. Lincoln Spring Creek Channel Restoration.** Lincoln Spring Creek (Lewis and Clark County) is a tributary to Keep Cool Creek in the upper Blackfoot watershed. The stream had been degraded from livestock grazing, undersized culverts, and other land use practices in the area. This project restored approximately 9,000 ft of spring creek. Treatments included narrowing and

deepening the channel, increasing sinuosity, placement of woody debris to increase habitat complexity, installation of sod mats on stream banks to improve stability, and removal and replacement of three undersized culverts. Grazing will be managed to protect the investment in restoration. **Completed.**

- 13. Little Blackfoot River Enhancement. The Little Blackfoot River (Powell County) is an important tributary to the upper Clark Fork River. The Little Blackfoot supports a mixed salmonid assemblage and is extremely popular with local anglers. Portions of the stream have been damaged by previous grazing practices and channelization. This project would restore the 2.6 miles reach of stream located just upstream from Highway 12. Treatments include: 4,300 ft of riparian fencing, installation of 50 habitat improvement structures, stabilizing 2,300 ft of bank using natural materials, replanting of riparian vegetation, and some channel changes to simulate a more natural geometry. Weed control and monitoring are also part of the project plan. **Pending.**
- **14.** *Lolo Creek Culvert Replacements*. Lolo Creek (Missoula County), tributary to the Bitterroot River, supports a mixed salmonid assemblage, including bull trout and cutthroat trout. Movement into spawning tributaries is impaired by several undersized culverts. This project involves replacement of 5 culverts that have been identified as among the most important barriers to remove. **Pending.**
- **15. Poorman Creek Fish Passage Enhancement.** Poorman Creek (Lewis and Clark County) is a highly important tributary located in the upper Blackfoot River watershed. Poorman Creek is a bull trout spawning stream and also supports genetically pure westslope cutthroat trout. Culverts on a road crossing located about 2.8 miles upstream from the mouth presently act as a barrier to fish migration. This project would replace these culverts with a full span bridge. **Pending.**
- **16. Praine and Andrews Creeks Riparian Fencing.** Praine and Andrews creeks (Ravalli County) support both resident and fluvial westslope cutthroat trout. Grazing had impacted both streams. Additionally, undersized culverts on both streams impeded migration. This project included riparian fencing that excludes 0.7 miles of Praine Creek and 0.5 miles of Andrews Creek from grazing. One culvert on each stream also was replaced with a larger, embedded culvert to improve connectivity. **Completed.**
- **17. South Fork Ross Creek Enhancement.** South Fork Ross Creek (Gallatin County), a secondary tributary to Smith Creek, supports a mixed salmonid fishery. This project, located entirely on private property, involved restoration of 1,430 ft of Ross Creek and 1,000 ft of a spring. **Completed.**
- **18. Spring Creek Culvert Replacement.** Spring Creek (Madison County) is a tributary to the Beaverhead River near Beaverhead Rock. A culvert, located 0.3 miles upstream from the confluence, was undersized and a barrier to fish

- migration. This project involved replacing a 48-inch culvert with an 83-inch X 128 inch squash culvert. **Completed.**
- **19.** *Theil Creek Non-Native Fish Barrier.* Theil Creek (Carbon County), located NE of Red Lodge, was selected as a refuge stream for genetically pure Yellowstone cutthroat trout. Brook trout were removed from the stream above a natural temporary barrier. This project involved construction of a permanent barrier on Theil Creek. The stream is now used to sustain Yellowstone cutthroat from nearby streams that were damaged during the Derby Mountain fire. **Completed.**
- **20.** Thompson Spring Creek Riparian Fencing. Thompson Creek (Gallatin County) supports a mixed population of salmonids and, in a restored condition, could become an important spawning stream for Gallatin and East Gallatin River fishes. Grazing had impacted portions of the stream flowing through the Taylor and Heath properties. This project installed riparian fencing and armored stanchion water gaps to improve streamside grazing management along 0.83 miles of stream. **Completed.**
- 21. Yellowstone Tributary Fish Screens. The upper Yellowstone River drainage (Park County) is home to the most important remaining populations of Yellowstone cutthroat trout in North America. Three tributaries, Big Creek, South Fork Fridley Creek, and Mol Heron Creek support spawning runs of Yellowstone cutthroat but irrigation diversions presently entrain spawning adults as well as newly out-migrating fry and fingerling from all of these streams. Fish screens have been designed to fit irrigation diversions located on Big and Mol Heron creeks and a fish ladder has been designed for installation on South Fork Fridley Creek. These projects have received previous program funding. However, because costs have continued to increase in recent months, these projects remain under-funded. This proposal is for supplemental funding. Ongoing.
- 22. Big Hole River Riparian Fencing. See background information presented in Projects 1 and 2. This project, located near the town of Wisdom, involves installation of about 4.0 miles of riparian fencing and 1.0 mile of cross fencing that will improve grazing management along 2.25 miles of the river. Three hardened crossings also will be installed. The riparian area will be managed using short duration, high intensity grazing during the fall. The success of this approach will be evaluated at the end of each grazing season and adjusted as needed. Pending.
- **23. Big Hole River Diversion Restoration.** See background information presented in Projects 1 and 2. This project, located on the Blake Huntley Ranch, includes upgrades to three irrigation diversion structures and installation of water measuring devices that will allow for more efficient use of irrigation diversion water. The resulting conservation of water will improve stream flows in the upper Big Hole. **Pending.**

- **24. Big Hole River Riparian Fencing.** See background information presented in Projects 1 and 2. This project, located on the Ted Christiansen Ranch, involved installation of fencing to create a riparian pasture. Electric fencing also was installed to protect stream banks and an off-stream well was developed to enhance grazing management. Approximately 1.7 miles of stream were protected. **Completed.**
- **25.** *Cottonwood Creek Riparian Fencing.* Cottonwood Creek (Powell County) is a tributary to the middle Blackfoot River that supports a mixed salmonid fishery including bull and cutthroat trout. This project, located on the Dreyer Ranch, involves installation of an improved culvert, replacement of ineffective fencing, development of off-stream water, and improvements to a ford. **Pending.**
- **26. Fish Creek Channel Restoration.** Fish Creek (Jefferson County) enters the Jefferson River between Willow Springs Creek and the Boulder River. Fish Creek has potential to improve recruitment of brown and rainbow trout to the Jefferson but the channel is overly widened and shallow. This project, located on Klos Ranch, involved treating two segments of stream that together are about 3,600 ft long. Treatments included removing fine sediment, narrowing and deepening the channel, installation of riparian fencing, and construction of two bridges. **Completed.**
- **27. LaMarche Creek Stock Water Well.** Lamarche Creek (Deer Lodge County) is one of the most important spawning streams for Big Hole River fishes, including arctic grayling. Unmanaged grazing on portions of LaMarche Creek have degraded riparian areas and impacted the stream. This project involves installation of a well, pipeline, and three stock watering areas that will encourage greater utilization of upland areas by cattle and reduced use of riparian areas. **Pending.**
- **28. Murphy Spring Creek Fish Screen.** Murphy Spring Creek (Powell County) is a tributary to the North Fork of the Blackfoot River and provides spawning and rearing of bull and cutthroat trout. This project involved installation of a Coanda type fish screen that eliminated entrainment of fish into an irrigation diversion. **Completed.**
- **29.** *Rock Creek Habitat Enhancement.* Rock Creek (Granite County) is one of Montana's premier trout streams and supports a mixed population of salmonids, including bull trout and cutthroat trout. This project, located on the Rocking K Ranch, seeks to improve pool habitat by using a variety of means including adding large woody debris to the channel, installing J-hook and W rock weirs, and adding boulder clusters to enhance in-stream habitat. **Pending.**
- **30.** *Rock Creek Culvert Conversion.* Rock Creek (Powell County), one of the most important tributaries to the North Fork of the Blackfoot River, supports a mixed salmonid fishery that includes bull and westslope cutthroat trout. A stream ford

- located about 4 miles upstream from the mouth was unstable and a significant source of sediment to the stream. This project replaced the ford with a pipe arch culvert. **Completed.**
- **31. Rock Creek and Big Lake Creek Fish Ladders.** Rock and Big Lake creeks (Beaverhead County) are tributaries to the Big Hole River in the Wisdom area. Irrigation diversions located on these streams are presently acting as migration barriers to fluvial arctic grayling as well as other fishes. This project involves installation of Denil type fish ladders on three diversions. **Pending.**
- 32. South Fork Big Swamp Creek Channel Restoration. South Fork Big Swamp Creek (Beaverhead County) is a tributary to the Big Hole River near Wisdom. The stream flowed through a confined animal feeding operation, which severely degraded the channel and created a significant nutrient source to the stream. This project relocated the channel around the feedlot. The new channel mimicked the historic meander pattern and was lined with wetland sod mats. The new channel was fenced and livestock excluded. A small wetland was created to treat overland flow. Off stream watering was developed and a gated water gap was constructed as a back up. Completed.
- **33. Swamp Creek Riparian Fencing.** Swamp Creek (Beaverhead County) is an important tributary to the upper Big Hole River that has been impacted by grazing. This project involves construction of riparian fencing along 6.25 miles of stream; development of two solar paneled, off-stream, stock-water wells; and construction of .35 miles of pasture fence needed to facilitate a grazing management program that will protect streamside areas. The project spans properties owned by three landowners. **Pending.**
- **34. Threemile Creek Channel Enhancement.** Threemile Creek (Ravalli County) supports an abundant brook trout population as well as westslope cutthroat trout. Portions of the channel located on the Frank Mogan property are degraded due to previous grazing and upstream activities that generated excessive sediment. This project involves stabilizing eroding banks using fabric- encapsulated soil lifts and re-vegetation. Additionally, the channel will be narrowed and deepened. Approximately 3,400 feet of bank will be treated. Streamside grazing will be eliminated for five years and managed to protect riparian areas thereafter. **Pending.**
- **35. Tiber Reservoir Habitat Enhancement**. Tiber Reservoir (Liberty County) supports a popular cool water fishery that includes walleye and yellow perch. Yellow perch rearing and survival is limited by a lack of hiding cover. This project involved placement of weighted Christmas tree reefs in known spawning areas located in the Willow Creek Arm. **Completed.**
- **36.** Whites Gulch fish Barrier. White's Gulch (Broadwater County) supports a genetically pure population of westslope cutthroat trout in its headwaters. **The**

stream historically was placer mined. A wooden barrier that was constructed in 1996 currently maintains the genetic integrity of the population. This project seeks to replace the wooden barrier with a more permanent structure with design features that that will improve the long-term effectiveness of the structure. **Pending.**

Project Descriptions – 2008

(italicized projects receive funding from HB647 because they restore habitat for bull trout and/or cutthroat trout)

- **1.** *Blackfoot River Fencing.* The Blackfoot River (Missoula County) supports populations of native bull and westslope cutthroat trout. Riparian areas on the Sansalone and Vannoy ranches suffer from unlimited grazing access to streamside areas. This project involves fencing to improve grazing management and stock tank development to provide off-stream watering. **Pending.**
- 2. Brackett Creek Channel Stabilization. Brackett Creek (Park County), and tributaries Nixon and Miles creeks, support a pure strain Yellowstone cutthroat trout population. Portions of these streams, as they flow through the Double D Ranch, suffer from damage caused by unrestricted riparian grazing. This project involves improving grazing management and restoring damaged streambanks and riparian areas. Treatments include back-sloping eroding banks, installation of erosion control fabric, planting of shrubs and seeding, installation of riparian fencing and development of off-stream watering. Pending.
- 3. Cedar Creek In-stream Water Purchase. Cedar Creek (Park County) is one of the most important Yellowstone cutthroat trout spawning tributaries in Paradise Valley. FWP has leased water for in-stream flow purposes in Cedar Creek for a number of years to enhance spawning and rearing habitat for cutthroat. During the last legislative session, FWP was given authority to permanently acquire water rights for in-stream flow purposes on up to 12 streams. This project involved the permanent acquisition of Cedar Creek water at flows of up to 7 cfs and at least 1.7 cfs. This water right is the second most senior on the stream. Completed.
- **4.** Cottonwood Creek Fish Passage Improvement. Cottonwood Creek (Park County) supports a mixed salmonid fishery that includes Yellowstone cutthroat trout. An existing irrigation diversion located on the Arthun Ranch is presently a barrier to fish migration. Moreover, the ditch leaks even when closed, contributing to stream dewatering during low flow periods. This project involves replacing the existing diversion and installing a denil fish ladder on the new structure to provide fish passage. **Pending.**
- **5.** *Dunham Creek Riparian Enhancement.* Dunham Creek (Powell County) supports important spawning habitat for fluvial bull and westslope cutthroat trout. Dunham Creek was the site of a previous restoration project but noxious weeds have colonized floodplain areas. This project involves diversifying the floodplain

to create conditions that are more favorable for support of a native plant assemblage. Treatments include excavating floodplain swales, adding woody debris, controlling weeds, and installation of vegetated soil lifts and coir logs. Containerized plantings of native shrubs will be completed to facilitate recovery. Approximately 1 mile of stream will be treated. **Pending.**

- **6.** East Fork Bull River Channel Stabilization. East Fork Bull River (Sanders County) supports native bull and westslope cutthroat trout. A high flow event that occurred in November of 2006 caused extensive stream bank failure and triggered a slide that routed the channel into a steep eroding slope. This project involves routing the stream away from the slope and creating habitat features that are favorable for fish. Approximately 800 ft of stream will be treated. **Ongoing.**
- 7. East Fork Rock Creek Riparian Fencing. East Fork Rock Creek (Granite County) supports a mixed salmonid assemblage that includes westslope cutthroat trout. Riparian vegetation on the Jeffrey and Laurie Cadieux property has been altered by past grazing practices. This project involves installation of riparian fencing along approximately 3 miles of stream. A 75 ft wide buffer strip will be maintained and streamside areas will be excluded from grazing. Containerized willows and cottonwoods will be planted in riparian areas. Pending.
- **8.** *Elk Creek Riparian Fencing*. Elk Creek (Missoula County) supports a mixed salmonid population that includes fluvial westslope cutthroat trout. Riparian areas in the lower reaches of the stream suffer from overgrazing. This project involves installation of electric fencing to restrict riparian grazing and installation of offstream watering tanks. Approximately one mile of stream will be treated. **Pending.**
- **9.** *Enders Spring Creek Channel Restoration.* Enders Spring Creek (Powell County) is a tributary to the North Fork of the Blackfoot River. Limited numbers of bull trout have been sampled in the stream but it is severely degraded from past grazing practices. This project involves restoring approximately 2 miles of stream. Treatments include narrowing and deepening the channel, increasing sinuosity, adding woody debris to the channel, and placement of sod mats to stabilize stream banks. **Pending.**
- **10. Gold Creek Irrigation Efficiency.** Gold Creek (Powell County) sustains a spawning run of brown trout from the Clark Fork River and supports a resident trout fishery as well. The lower mile of stream is overgrazed and suffers from a feedlot located directly on the stream. Dewatering also is a concern. This project involves moving the feedlot off the channel, fencing one mile of stream to create a riparian pasture, and replacing a flood irrigation system with three center pivots. The project will result in an additional 6.5 cfs in the lower mile of stream. **Ongoing.**

- 11. Feeder Creek Culvert Replacement. Kilbrennan Lake (Lincoln County) supports a newly introduced population of Columbia redband trout. Feeder Creek is a stream that enters the lake and provides spawning habitat. However, a perched culvert located at a road crossing about 600 ft upstream from the lake is presently a barrier to fish migration. This project involves replacing the existing culvert with a larger culvert that will provide fish passage and open up an additional 0.5 miles of stream to spawning. Cancelled.
- 12. Locke Creek Fish Passage. Locke Creek (Park County) previously supported a spawning run from the Yellowstone River of Yellowstone cutthroat trout. However, a hard point near the mouth of the Locke Creek channel caused by a railroad crossing and the subsequent down-cutting of the Yellowstone River have resulted in perching of the Locke Creek channel, creating a fish passage barrier. This project involves construction of a series of step pools to re-establish fish passage into Locke Creek. A manually operated gate will also be installed downstream of the culvert to facilitate selective passage. Pending.
- **13.** *Meadow Creek Culvert to Bridge Conversion.* Meadow Creek (Ravalli County), located on the Bitterroot National Forest, supports spawning and rearing habitat for both bull and westslope cutthroat trout. However, an existing culvert on a USFS road is presently a partial barrier to fish migration. This project would replace the existing culvert with a full span bridge. **Pending.**
- **14. Moose and Swamp creeks Off-stream Livestock Water.** Moose and Swamp creeks (Beaverhead County), located in the upper Big Hole River drainage, are important spawning streams for fluvial arctic grayling. Improved riparian grazing management is an important component of the CCAA for the Big Hole. This project involves installation of off-stream watering facilities that will improve grazing management. **Pending.**
- **15.** *Morrell Creek Fish Passage and Screens.* Morrell Creek (Missoula County) is one of the most important bull trout spawning streams in the Clearwater River drainage. Two major irrigation diversion located near the mouth are partial barriers to fish migration and potentially entrain bull trout. This project involves replacing two old wooden irrigation diversions with rock weirs, and installation of new head gates equipped with fish screens and water measuring devices that will allow for more careful flow management. **Ongoing.**
- **16.** North Fork Highwood Creek and Smith Creek Fish Barriers. North Fork Highwood and Smith creeks (Chouteau County) presently support brook trout and hybridized westslope cutthroat trout. This project involves installation of barriers on both streams, removal of all salmonids, and re-introduction of pure strain westslope cutthroat trout. Approximately 4 miles of stream will be isolated above the barriers. **Pending.**

- 17. Prickly Pear Creek In-stream Flow Enhancement. Prickly Pear Creek (Lewis and Clark County) supports a mixed salmonid fishery but chronic dewatering during July and August limits fish populations throughout much of the Helena Valley. This project involved shutting down an irrigation system that uses approximately 30 cfs of Prickly Pear Creek water and replacing the diverted water with Canyon Ferry Reservoir water purchased from the Bureau of Reclamation. The term of the project was one year. Three miles of dry stream were re-watered and flows enhanced in additional downstream reaches. Completed.
- **18.** *Thompson River Riparian Enhancement.* The Thompson River (Sanders County) supports a mixed salmonid fishery that includes native bull and westslope cutthroat trout. Invasion of exotic reed canary grass has negatively impacted riparian areas by suppressing native vegetation. A previous project to reestablish native riparian plant communities along portions of the Thompson River were successful. This proposal involved installing browse protectors around native shrubs that have become established to enhance their chance of survival. **Completed.**
- 19. York Gulch Riparian Fencing. York Gulch (Deer Lodge County) supports the only genetically pure population of westslope cutthroat trout in the upper Big Hole River drainage. Unrestricted grazing in riparian areas has degraded the stream. This project involves installation of electric fencing and construction of three hardened cattle crossings to facilitate grazing management. Irrigation diversions in the same drainage are being reconstructed and fitted with stream gauges that will allow for more careful management of water withdrawal. Pending.
- **20. Beaver Creek Fish Passage Enhancement.** Beaver Creek (Hill County) supports a mixed warmwater fish assemblage that includes sauger. Fish from the Milk River move into Beaver Creek to spawn. However, an undersized culvert impedes fish passage at the project site, which is located about three miles upstream from the confluence with the Milk River. This project involves replacing the culvert with a full-span bridge. **Pending.**
- **21. Cramer Creek Channel Restoration.** Cramer Creek (Missoula County) supports a mixed salmonid assemblage. The West Fork of Cramer Creek was diverted out if its historic channel about 40 years ago. This project involves reactivating the original channel, which will restore nearly 1500 linear feet of length. The project includes channel reconstruction and revegetation. **Pending.**
- **22. Fish Creek Channel Restoration.** Fish Creek (Jefferson County) is an important spawning stream for brown and rainbow trout from the Jefferson River. This is the third in a series of projects to restore various reaches of Fish Creek. This project involves sediment removal, narrowing and deepening the channel, installation of a bridge, re-construction of water gaps for cattle, improvements to

- an irrigation diversion, and riparian fencing. Approximately 4,300 ft of stream will be treated. **Pending.**
- **23.** *Deer Creek Fish Passage Enhancement.* Deer Creek (Missoula County) supports one of the largest runs of fluvial westslope cutthroat trout in the middle Clark Fork. However, an undersized culvert located in its lower reaches is presently a partial barrier to fish migration. This project involves replacing the existing culvert with a larger arch culvert. **Pending.**
- **24. North Fork Smith River Riparian Fencing.** North Fork Smith River (Meagher County) supports a mixed salmonid fishery. The stream, as it flows through the Gene Olsen Ranch, is heavily impacted by grazing. This project involves constructing riparian fencing along 2.11 miles of stream (both sides), developing off-site water, and treating selected reaches of stream bank that are heavily eroded. **Pending.**
- **25.** *Snowbank Creek Diversion Modification.* Snowbank Creek (Lewis and Clark County) supports bull and westslope cutthroat trout. An unmanaged diversion structure presently routes water from Snowbank Creek into Snowbank Lake. The system as it exists, dewaters Snowbank Creek below the diversion and entrains migrating cutthroat and bull trout in Snowbank Lake. This project involves modifying the diversion to re-establish fish passage, screening the diversion to eliminate entrainment, and a water management plan that will restore flows in Snowbank Creek. **Pending.**
- **26.** Wheelbarrow Creek Livestock Water Gaps. Wheelbarrow Creek (Ravalli County) supports a mixed salmonid fishery. Portions of Wheelbarrow Creek as it flows through the Wheelbarrow Creek Ranch are degraded as a result of cattle use. This project involves construction of three gravel-hardened water gaps, reshaping 90 ft of channel, installation of coir logs along 80 ft of bank, and revegetation of selected stream banks. **Pending.**
- 27. White's Gulch Fish Barrier Supplemental. White's Gulch (Broadwater County), located on the Helena National Forest, supports an important population of genetically pure westslope cutthroat trout. This stream was historically placer mined. A barrier was installed eleven years ago to prevent competition from brook trout, which are abundant downstream of the barrier. However, the current barrier is in need of replacement. This project involves replacing the existing barrier. This project had previously been funded but the cost of the barrier has increased. Pending.









Photo Illustration 1. The upper two photos display a fish passage improvement project on Cottonwood Creek, a tributary to the Blackfoot River. This project replaced an existing perched culvert (upper left photo) with a bridge (upper right photo) to open upstream fish passage for both westslope cutthroat trout and bull trout. The lower two photos display a fish passage improvement project on Meadow Creek, a tributary to the East Fork Bitterroot River. This project also replaced an existing culvert (lower left photo) with a bridge (lower right photo) to enhance fish passage for both westslope cutthroat trout and bull trout.





Photo Illustration 2. Fish passage barrier construction on Crooked Creek, a tributary to the Big Horn River, located south of Billings. Crooked Creek supports one of the eastern most populations of Yellowstone cutthroat trout. A natural passage barrier that protected the genetic integrity of the population washed out during a 100-year rainstorm. This project involved reconstruction of a passage barrier near a natural bedrock constriction to protect this unique population from invasion by non-native fishes. The upper photo shows the barrier under construction and the lower photo shows the barrier upon completion.





Photo Illustration 3. Installation of large woody debris into Beavertail Pond, located near the community of Clinton in the Clark Fork drainage. The strategic placement of large conifers along the shoreline (upper photo) and salvaged Christmas trees (lower photo) provides cover and habitat complexity for yellow perch, pumpkinseed and largemouth bass.





Photo Illustration 4. Fish screens installed on two irrigation diversions to prevent fish from being lost down irrigation systems and, at the same time, allowed water users to obtain their water in an unimpeded manner. The upper photo shows a coanda style fish screen and fish passage ladder installed on Murphy Spring Creek, a tributary to the North Fork Blackfoot River. The stream is important to both westslope cutthroat trout and bull trout. The lower photo shows a drum style screen installed in a diversion located on Big Creek, a tributary to the upper Yellowstone River. Big Creek supports significant spawning runs of Yellowstone cutthroat trout.





Photo Illustration 5. Upstream fish passage at the T&Y diversion on the Tongue River, a tributary to the Yellowstone River near Miles City. The T&Y diversion dam, located about 20 miles upstream from the confluence with the Yellowstone River, acted as a fish passage barrier and blocked spawning runs of fish from the Yellowstone and lower Tongue. A fish passageway was constructed around the diversion, enhancing upstream passage for a rich assemblage of native warm water fishes. The upper photo shows construction activity on the passageway with the dam showing on the extreme right. The lower photo shows the completed passage channel.








Photo Illustration 6. Channel restoration on Eustache Creek, a tributary to Ninemile Creek in the Clark Fork watershed. Historical placer mining in the Eustache drainage created a braided and intermittent stream channel (upper photo). Installation of a series of ground water retention sills (middle photo) resulted in the establishment of a permanently flowing stream channel (lower photo), benefiting both westslope cutthroat trout and bull trout. Photos provided by the USFS.





Photo Illustration 7. Channel restoration on Box Elder Creek, a tributary to Telegraph Creek and ultimately Fort Peck Lake. The project restored watershed connectivity by reconstructing a natural meandering channel that historically had been leveled for farming practices. The project also is working towards re-establishing native prairie grasses and streamside woody vegetation. The upper photo shows the area where the stream channel had been obliterated by past farming practices. The lower photo shows the newly restored channel. This project benefits a diverse assemblage of native prairie fish species.






Photo Illustration 8. Riparian habitat enhancement and bank stabilization on a 3,000-foot reach of the Missouri River, located near the community of Craig in Lewis and Clark County. The upper photo shows the actively eroding riverbank (far bank) prior to restoration. The lower photo shows the restored riverbank. The work involved bank sloping and re-vegetation, riparian fencing and off river livestock water development. The project benefits both rainbow trout and brown trout residing in the river.



Photo Illustration 9. Installation of a large siphon located underneath Skalkaho Creek at the Hedge Canal crossing near Hamilton. Skalkaho Creek is a significant tributary to the Bitterroot River. The installed siphon separates canal water from creek water and prevents the loss of fish into the large irrigation system. The upper photo shows the Hedge Canal (foreground) entering into and intermingling with Skalkaho Creek prior to the installation of the siphon. The middle photo shows the construction of the siphon inlet works. The lower photo shows the completed siphon (without the controlling headgate installed). This project benefits both westslope cutthroat trout and bull trout.

Appendix A

Future Fisheries Improvement Program Fisheries Monitoring Report 2008

Prepared by

Linnaea Schroeer-Smith

Montana Fish, Wildlife and Parks 1420 E. Sixth Ave Helena, Montana 59620-0701

December 2008

Table of Contents

| Table of Contents | ii |
|---|-----|
| List of Figures | iii |
| Introduction | 1 |
| Big Hole River Drainage | |
| Big Hole River Ralston Riparian Fence Project | 2 |
| Big Hole River Riparian Fencing Harrington Reach Project | 2 |
| Big Hole River Riparian Fencing Christiansen Reach Project | 3 |
| LaMarche Creek Stock Water Project | 3 |
| Swamp Creek Riparian Fencing Project | 4 |
| Big Hole River Huntley Diversion Restoration Project | |
| Bitterroot River Drainage | 5 |
| Meadow Creek Culvert to Bridge Conversion Project | 5 |
| Blackfoot River Drainage | 6 |
| Ashby Creek Stream Channel Restoration Project | 6 |
| Bear Creek Channel Restoration Project | 7 |
| Chamberlain Creek Restoration Project | 8 |
| Cottonwood Creek Restoration (various projects) | 9 |
| Enders Spring Creek Channel Reconstruction Project | 11 |
| Gold Creek Pool Development Project | 12 |
| Jacobson Spring Creek Channel Reconstruction Project | 13 |
| Kleinschmidt Creek Channel and Riparian Restoration Project | 15 |
| Lincoln Spring Creek Channel Reconstruction Project | 16 |
| McCabe Creek Restoration Project | 17 |
| Murphy Spring Creek Fish Screen Project | 18 |
| Nevada Spring Creek Channel Reconstruction Project | 19 |
| Pearson Creek Habitat Restoration Project | 20 |
| Poorman Creek Channel Restoration Project | 21 |
| Rock Creek Ford to Culvert Conversion Project | 22 |
| Snowbank Creek Diversion Modification Project | 24 |
| Warren Creek Channel Restoration Project | |
| Clark Fork River Drainage | 27 |
| Upper Willow Creek Channel Restoration Project | 27 |
| Jefferson River Drainage | 28 |
| Sappington Spring Creek Spawning Channel Project | 28 |
| Willow Springs Creek Spawning Habitat Enhancement Project | 29 |
| Antelope Creek Channel Reconstruction Project | |
| Parson's Slough Spawning Habitat Enhancement Project | 31 |
| Judith River Drainage | 32 |
| South Fork Judith River Fish Passage Barrier Project | 32 |
| Marias River Drainage | 32 |
| Tiber Reservoir Perch Habitat Project | 32 |

| Missouri l | River Drainage34 |
|------------|--|
| | k Off-Channel Livestock Water Project34 |
| Yellowsto | ne River Drainage35 |
| | e Creek Brook Trout Removal Project35 |
| Goose Cre | ek Brook Trout Removal Project37 |
| Thiel Cree | k Fish Barrier Project38 |
| Emigrant S | Spring Creek Channel Restoration Project |
| | |
| | |
| | List of Figures |
| Figure 1. | Densities of age 1 and older rainbow trout for Bear Creek at mile 1.1, 1998-2007 |
| Figure 2. | July water temperatures for Chamberlain Creek at stream mile 0.1, 1999, 2000, 2005 and 2007 |
| Figure 3. | Densities of age 1 and older WSCT in Chamberlain Creek at mile 0.1, 1989-2007 |
| Figure 4. | Densities for age 1 and older native salmonids in Cottonwood Creek at mile 12.0, 1996-2007. |
| Figure 5. | CPUE for salmonids in Cottonwood Creek at mile 7.5 in 1991, 1997 and 2007 |
| Figure 6. | CPUE for age 1+fish in Gold Creek at mile 1.9, 1996-2006 |
| Figure 7. | Pre-and post restoration channel measurements for the lower 0.7 miles of |
| · · | Jacobsen Spring Creek14 |
| Figure 8. | CPUE for salmonids in Jacobsen Spring Creek at stream mile 0.6, 200514 |
| Figure 9. | 2007Pre (2004) and post-project (2006) max/min daily water temperatures for Jacobsen Spring Creek near mouth, summer 2004 and 200614 |
| Figure 10. | Estimated densities of age 1 and older brown trout in two sections of Kleinschmidt Creek, 1998-2007. |
| Figure 11. | Longitudinal profile for Lincoln Spring Creek |
| | Densities of age 1 and older fish in McCabe Creek at mile 2.2, 1999-200717 |
| | CPUE for salmonids in Murphy Spring Creek at mile 0.6, 2001-200718 |
| Figure 14. | July water temperatures for Nevada Spring Creek near the mouth, 1994, and 2000-2007. |
| Figure 15. | Densities for age 1 and older salmonids at two locations on Nevada Spring Creek 2000-2007 |
| Figure 16. | Densities of age 1 and older WSCT in Pearson Creek at miles 0.5 and 1.1, 1999-2007. |
| Figure 17. | CPUE for fish in Poorman Creek at two locations, 2001-200722 |
| Figure 18. | Densities of age 1 and older brown trout in Rock Creek at mile 1.6, 2001-200723 |
| Figure 19. | CPUE for native fish at three locations on Snowbank Creek, 2003-200724 |
| - | CPUE for salmonids at five sites in Warren Creek, 2000-200726 |
| Figure 21. | July water temperatures for lower Warren Creek (mile 1.1), 2000-200726 |

| Figure 22. | A comparison of estimated numbers of trout greater than 75mm in total length between a control and restored reach in Upper Willow Creek, Montana | _ |
|------------|--|-----|
| Figure 23. | Brown and rainbow trout redd counts in Willow Springs from 1990 to 2007 | 7. |
| | | 29 |
| Figure 24. | Brown and rainbow CPUE trend in Willow Springs from 1992-2007 | |
| Figure 25. | Parson's Slough redd counts 2003-2007 | 31 |
| Figure 26. | Mean number of forage fish sampled in beach seine hauls in Tiber Reservo | ir, |
| • | 1993-2008 | 33 |
| Figure 27. | Brown and rainbow trout CPUE trend in Deep Creek 1992-2007 | 34 |
| Figure 28. | Map of Goose Creek and surrounding area | 37 |
| _ | Yellowstone Cutthroat trout redds in Emigrant Spring Creek | |
| | | |

Introduction

This report summarizes the results of monitoring conducted from 2007-2008 to evaluate the effectiveness of selected habitat restoration projects funded through the Future Fisheries Improvement Program (FFIP).

The success of fish habitat restoration projects is dependant on a wide range of variables, many of which are beyond the control of the project applicant and attending biologist. Much of the State remained in drought conditions in 2007 for the seventh straight year with record-high temperatures, while 2008 saw a return to more average rainfall and temperatures. Such fluctuations exert a tremendous influence on fish populations.

Still, monitoring is an essential tool to help biologists, engineers, and landowners understand what types of projects provide the most benefits to fish populations, even in the midst of widely-ranging climatic conditions. Biologists are seeing that in many instances, fish abundance indices remained stable or increased despite extremely low base flows in sampled reaches of FFIP projects. These data suggest that for many streams, low flows caused by drought can be partially mitigated through the types of habitat improvement projects detailed in this report.

This report presents data collected for 37 projects on 32 different streams and one reservoir. These data, as well as conclusions, are considered preliminary because it often takes five years or more for fish populations to fully respond to habitat improvement treatments.

Big Hole River Drainage

Big Hole River Ralston Riparian Fence Project

WATER NAME: Bryant Creek and Big Hole River (Big Hole River)

DATA PROVIDED BY: Jim Magee, FWP

FFI NUMBER: 002-07

STATUS: Completed in November 2007.

Restoration Objectives: To enhance riparian vegetative community that will stabilize banks, reduce sedimentation, provide cover, decrease temperatures and develop habitats that benefit Arctic grayling and numerous other native and sportfish species. This project will enhance riparian vegetation and stream banks by fencing the stream corridor and creating multiple pastures, and by providing an alternate water source for livestock. This project will include a grazing management plan developed through the CCAA Program.

Project Description: Riparian fence was constructed on Approximately 2.7 miles of stream bank on the Big Hole River and 0.5 miles on Bryant Creek. A wildlife exclusion fence has been built to protect haystacks. Two measuring devices were also installed in irrigation diversions to allow the landowner to better manage diverted water.

Monitoring: The new riparian fence allows the landowner flexibility in grazing management that includes pasture rotations. The change in livestock management is benefiting riparian and stream channel function. Stock water system is currently being developed though the contributing funding sources.

Big Hole River Riparian Fencing Harrington Reach Project

WATER NAME: Big Hole River

DATA PROVIDED BY: Jim Magee, FWP

FFI NUMBER: 026-07

STATUS: Completed in Fall 2008

Restoration Objectives: To enhance riparian vegetative community that will stabilize banks, reduce sedimentation, provide cover, decrease temperatures and develop habitats that benefit Arctic grayling and numerous other native and sportfish species. This project will create multiple pastures and will coincide with a grazing management plan developed through the CCAA Program.

Brief Project Description: Riparian fence was constructed on approximately 3.0 miles of streambank on the mainstem Big Hole River just north of Wisdom. Grazing management that benefits stream channel and riparian vegetation will begin in fall 2008.

Monitoring: Monitoring will begin in 2009.

Big Hole River Riparian Fencing Christiansen Reach Project

WATER NAME: Big Hole River

DATA PROVIDED BY: Jim Magee, FWP

FFI NUMBER: 028-007

STATUS: Completed in fall 2007.

Restoration Objectives: To enhance riparian vegetative community that will stabilize banks, reduce sedimentation, provide cover, decrease temperatures and develop habitats that benefit Arctic grayling and numerous other native and sportfish species. This project will create multiple pastures and will coincide with a grazing management plan developed through the CCAA Program.

Project Description: Permanent riparian fence was constructed on 1.25 miles of riverbank on the Big Hole River. Temporary electric fence was constructed on 1.7 miles of riverbank to create a riparian pasture and protect banks from livestock impacts. Riparian fences will break the property into multiple pastures.

Monitoring: Riparian fence provides landowner flexibility in grazing management that include pasture rotations and livestock management that benefited riparian and stream channel function in summer and fall 2008.

LaMarche Creek Stock Water Project

WATER NAME: LaMarche Creek (Big Hole River)

DATA PROVIDED BY: Jim Magee, FWP

FFI NUMBER: 031-007

STATUS: Project completed in fall 2008.

Restoration Objectives: The purpose of this project was to provide alternative water for livestock away from the stream and riparian area. The protected riparian vegetative community will stabilize banks, reduce sedimentation, provide cover, decrease temperatures and develop habitats that benefit Arctic grayling and numerous other native and sport fish species. This project will allow utilization of upland pastures and minimize impacts from livestock grazing in riparian areas. This project is part of a larger conservation plan developed through the Big Hole Arctic Grayling Candidate Conservation Agreement with Assurances Program (CCAA) for LaMarche Creek, which includes riparian fencing, pool enhancement, a grazing plan and an instream flow conservation plan.

Brief Project Description: A stock watering system was developed which involves drilling two wells and constructing a pipe line to provide water to stock water tanks. A total of 6,100 feet of pipeline will bring water from two new wells, to 3 stock tanks on upland pastures.

Monitoring: Project completed in fall 2008. Stock systems will be used in summer 2009.

Swamp Creek Riparian Fencing Project

WATER NAME: Swamp Creek (Big Hole River) DATA PROVIDED BY: Jim Magee, FWP

FFI NUMBER: 037-007

STATUS: Completed November 2008.

Restoration Objectives: Riparian fence will be constructed to enhance riparian vegetative community that will stabilize banks, reduce sedimentation, provide cover, decrease temperatures and develop habitats that benefit Arctic grayling and numerous other native and sportfish species. This project will create multiple pastures, and will coincide with a grazing management plan developed through the CCAA Program.

Project Description: Riparian fence will be constructed on 12.5 miles of streambank on Swamp Creek, a tributary to the Big Hole River. An additional 0.35 miles of pasture fence will be built and will allow landowner to utilize pastures outside riparian corridor. This is a multi-phase project. Construction of the riparian fence will be followed by developing two stock water wells and additional stream restoration efforts such as bank stabilization, native vegetation enhancement and planting etc. in 2009.

Monitoring: Grazing management will be implemented in 2009 that will benefit riparian vegetation. Additional riparian and habitat restoration will begin in fall 2009.

Big Hole River Huntley Diversion Restoration Project

WATER NAME: Big Hole River

DATA PROVIDED BY: Peter Lamothe, FWP

FFI NUMBER: 028-07

STATUS: Project construction scheduled for fall 2008.

Restoration Objectives: To allow more efficient use of irrigation diversion water. The resulting conservation of water will improve stream flows in the upper Big Hole.

Project summary: The NRCS, FWP and DNRC collaborated with Ralph Huntley and Son, Inc. to improve the ability to control and measure irrigation withdrawals from the Big Hole River at three points of diversion. The project will replace three existing diversions and four headgates in need of repair. The project will also install two irrigation water-measuring devices (i.e., flumes) in the associated irrigation systems.

Monitoring: Monitoring for this project will occur through the implementation of the site-specific plan (i.e., conservation plan) as part of the Big Hole Grayling CCAA Program. As part of this program the landowner will have to maintain diversions of irrigation water within the constraints of existing water rights for the property. The program also requires reductions in diversions of irrigation water as streamflow levels drop in this part of the watershed. Montana Fish, Wildlife and Parks is required to monitor compliance with the site-specific plan on an annual basis.

Bitterroot River Drainage

Meadow Creek Culvert to Bridge Conversion Project

WATER NAME: Meadow Creek (Bitterroot River) DATA PROVIDED BY: Michael J. Jakober, USFS

FFI NUMBER: 013-2008

STATUS: Completed in May 2008

Restoration Objectives: Meadow Creek, located on the Bitterroot National Forest in Ravalli County, supports spawning and rearing habitat for both bull and westslope cutthroat trout. However, an existing culvert on a USFS road presented a partial barrier to fish migration because of a two foot hydraulic jump at the inlet of the culvert. This project would replace the existing culvert with a full span bridge.

Project Summary: In May 2008 the Bitterroot National Forest removed the barrier culvert at the Road 5758 crossing of Meadow Creek, and a constructed a new bridge in its place. The bridge was sized to span the entire bankfull channel, and pass the 100-year flood with associated bedload and debris.

Monitoring: All sizes and life stages of bull trout and westslope cutthroat trout are now able to move freely past the Road 5758 crossing. This is expected to enhance spawning and rearing for both species in the future.

Blackfoot River Drainage

Ashby Creek Stream Channel Restoration Project

WATER NAME: Ashby Creek (Blackfoot River) DATA PROVIDED BY: Ron Pierce, FWP

FFI NUMBER: 002-005 STATUS: Completed in 2007

Restoration objectives: To protect the genetic purity of a WSCT population in the upper Ashby Creek watershed by using an existing wetland complex as a migration barrier, and improve WSCT habitat by creating a natural channel that provides complexity; increasing riffle-pool habitat features and available spawning substrate, shade, and small diameter wood recruitment to the stream channel. Another objective of the project is to improve and re-establish the functionality of the associated wetlands.

Project Summary: Ashby Creek is a 2nd order tributary to Camas Creek in the Union Creek basin that supports a genetically pure WSCT population. The upper reaches of Ashby Creek originate in forested areas on Plum Creek and BLM properties before entering private ranch lands near mile 3.0. Historical and recent agricultural practices have significantly altered Ashby Creek. Alterations include a diversion for irrigation, channel ditching, degraded stream banks from unrestricted livestock use, loss of woody plant communities, irrigation-related dewatering, and the draining of downstream wetlands.

Over the past several years a comprehensive restoration project plan was developed and finally implemented in 2007. The project included 1) reconstruction of three miles of stream that had been historically ditched, 2) enhanced instream flows, 3) improved upstream fish passage and the installation of a fish screen at a diversion point, 4) riparian grazing changes, and 5) shrub plantings. This project also connected Ashby Creek to an 80-acre scrub-shrub wetland in a manner that is designed to inhibit the upstream movement of fish.

Monitoring: In 2005, we established pre-project fish population survey sites at an upstream reference at mile 4.0. In 2007 we also established two fish population survey sites in the new channel at mile 3.0 and a downstream survey site at mile 2.0. At this early stage of post-project monitoring, we have identified no fish within either of the two new (treatment area) population-monitoring sites.

Bear Creek Channel Restoration Project

WATER NAME: Bear Creek (Blackfoot River) DATA PROVIDED BY: Ron Pierce, FWP

FFI NUMBER: 028-98 STATUS: Completed in 1999.

Restoration Objectives: Restore habitat degraded by historical activities in the channel, restore fish passage and thermal refugia, and improve recruitment of trout to the Blackfoot River.

Project Summary: Bear Creek, a small 2nd-order tributary to the lower Blackfoot River, flows six miles north to its mouth where it enters the Blackfoot River at rm 12.2 with a base-flow of 3-5 cfs. Bear Creek is one of the colder tributaries to the lower Blackfoot River.

Located on industrial forest and agricultural lands, Bear Creek has a long history of adverse habitat changes, which include use of undersized culverts, improper road drainage and resulting siltation, irrigation, channelization of the stream, excessive riparian grazing and streamside timber harvest. At least one road crossing is still considered a barrier to movement. Prior to restoration activities, these fisheries impairments contributed to the loss of migration corridors and the simplification and degradation of salmonid habitat. Many of these impairments were corrected in the late 1990s, and these included: 1) upgrading culverts and addressing road drainage problems; 2) improving water control structures at irrigation diversions; 3) reconstructing 2,000' of channel; 4) enhancing habitat complexity on an additional 2,000' of stream; 5) shrub plantings; and 6) the development of compatible riparian grazing systems for one mile of stream.

Monitoring: Bear Creek supports predominately rainbow trout and lower numbers of brown trout and brook trout in the lower stream, along with WSCT in the upper basin and very low densities of juvenile bull trout. Following restoration actions in 1999, fisheries monitoring has identified Bear Creek as an increasingly important spawning and rearing tributary to the lower Blackfoot River sport fishery.

In 2006 and 2007, we continued to monitor fisheries in a reconstructed section (mile 1.1) of Bear Creek. This

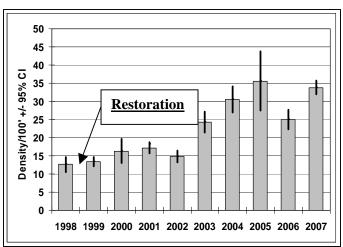


Figure 1. Densities of age 1 and older rainbow trout for Bear Creek at mile 1.1, 1998-2007.

monitoring has identified a general trend of increasing densities of juvenile rainbow trout (Fig. 1). We also tested for whirling disease at mile 1.1 in 2006 and found no infection.

Chamberlain Creek Restoration Project

WATER NAME: Chamberlain Creek (Blackfoot River)

DATA PROVIDED BY: Ron Pierce, FWP

FFI NUMBER: 009-97

STATUS: Completed in early 1990's and 1998.

Restoration objectives: Improve access to spawning areas; improve rearing conditions for WSCT; improve recruitment of WSCT to the Blackfoot River; provide thermal refuge and rearing opportunities for fluvial bull trout.

Project Summary: Chamberlain Creek is a small Garnet Mountain tributary to the middle Blackfoot River, entering near rm 43.9 with a base-flow of 2-3 cfs. Prior to 1990, sections of lower Chamberlain Creek were dewatered and severely altered (grazing and channelization), leading to sharp declines in WSCT densities. During the early 1990s, Chamberlain Creek was also one of the first comprehensive restoration projects within the Blackfoot Basin. Restoration emphasized road drainage repairs, riparian livestock management changes, fish habitat restoration, irrigation upgrades (consolidation of ditches, water conservation, elimination of fish entrainment and fish ladder installation on a diversion), conservation easements, and improved stream flows through water leasing. Restoration occurred throughout the drainage with an emphasis in the lower section.

Monitoring: Chamberlain Creek is a WSCT-dominated stream over its entire length although lower reaches also support rainbow and brown trout in low abundance.

Following restoration and WSCT recovery in lower Chamberlain Creek, radio telemetry identified Chamberlain Creek as a primary spawning stream for fluvial WSCT from the Blackfoot River (Schmetterling 2001). In 2006-07, we continued to monitor fish population densities, water temperature and whirling disease in the restoration area near the mouth. Fish population surveys at mile 0.1 identify >10 years of stable densities of age 1 and older WSCT (Figure 3). Periodic water temperature monitoring suggests recent warming (Figure 2).

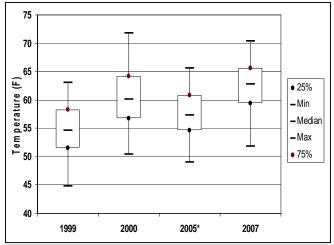


Figure 2. July water temperatures for Chamberlain Creek at stream mile 0.1, 1999, 2000, 2005 and 2007.

In 2007, we continued to test

Chamberlain Creek for whirling disease (using sentinel exposures) at an established downstream monitoring site (mile 0.1), and at two upstream (miles 0.7 and 3.8) locations. The two lower sentinel cages were placed up-and downstream of artificial ponds to help assess whether these stream-connected ponds might contribute to a high severity of disease as previously identified (Pierce et al 2006). This test identified mean grade infection rates were slightly higher downstream of the ponds than upstream of the ponds

(mean grade infection = 1.89 below verses 1.21 above). Interpreting these results however remains difficult, as the mean grade infection at mile 0.1 was notably lower in 2007 (1.89) than when last tested in 2005 (3.78). Consistent with earlier exposures, whirling disease was not detected at mile 3.8.

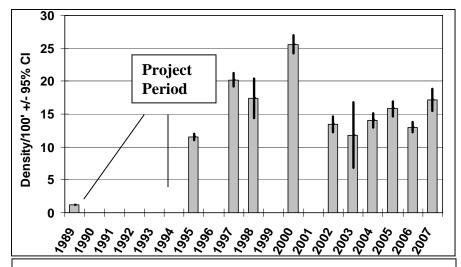


Figure 3. Densities of age 1 and older WSCT in Chamberlain Creek at mile 0.1, 1989-2007.

Cottonwood Creek Restoration (various projects)

WATER NAME: Cottonwood Creek (Blackfoot River)

DATA PROVIDED BY: Ron Pierce, FWP

FFI NUMBER: 007-96, 044-96, 037-97, 030-98, 008-99, 037-99, 038-99, 009-00, 010-00, 004-03, 002-06

STATUS: all completed

Restoration objectives: improve degraded habitat; eliminate fish losses to irrigation ditches; and restore instream flows and migration corridors for native fish.

Project Summary: Cottonwood Creek, a 3rd order stream, flows ~16-miles south from the Cottonwood Lakes and enters the middle Blackfoot River at rm 43 with a base-flow of ~15 cfs. Genetically pure WSCT and bull trout dominate the headwaters of Cottonwood Creek. Rainbow trout, brook trout and brown trout dominate middle to lower stream reaches. Cottonwood Creek is considered a "core area" and was designated as "proposed critical habitat" under the ESA for the recovery of bull trout.

Cottonwood Creek has been the focus of irrigation-related fisheries improvements since 1996. In 2006-07, fisheries improvements were undertaken in both the middle and upper reaches of Cottonwood Creek. In upper Cottonwood Creek, the Blackfoot Cooperators replaced an undersized (and perched) culvert at mile 15.9. This project restored fish passage to ~1.0 mile of stream, while correcting channel incision and erosion problems downstream of the culvert. Grazing and irrigation-related projects are now the focus of

developing projects on public lands along middle Cottonwood Creek. These developing projects result from livestock-related degradation of riparian areas on both the University of Montana (Bandy Experimental Ranch) and FWP (Blackfoot Clearwater Game Range - Dryer Ranch) properties. Additional fisheries impacts involve the unauthorized use of an FWP diversion during the native fish migration period. This use has compromised native fish migrations to upstream spawning areas in recent years.

In an attempt to address these concerns, both U of M and FWP have assessed their properties and are identifying steps to make necessary changes. These assessments include fish population surveys and spawning site surveys (Pierce et al 2006), as well as a series of riparian health assessments conducted by the U of M Forestry School in 2007. On the FWP properties, corrective measures include 1) the exclusion of livestock from immediate stream banks and degraded spring creek complexes, 2) upgrades at three stream crossing, 3) off-stream water developments, 3) the removal of a diversion, and 4) dedication of irrigation water rights to instream flows. On the Bandy Ranch, irrigation pump sites are being modified and attempts to correct riparian grazing problems are being pursued. Corrective measures, if successful, are expected to improve riparian health along the middle of Cottonwood Creek, while enhancing native fish conditions in middle and upper reaches of Cottonwood Creek.

Monitoring: In 2006 and 2007, we continued to monitor fish populations in upper and middle Cottonwood Creek (mile 12.0 and 7.5, respectively) where enhanced flow, irrigation ditch screening and diversion upgrades were made. Prior to 1997 this section was completely dewatered during late summer and fall by irrigation

At the upper Cottonwood Creek monitoring site (mile 12.0), age 1 and older WSCT have remained stable in recent years, following an initial increase in the late 1990s. Bull

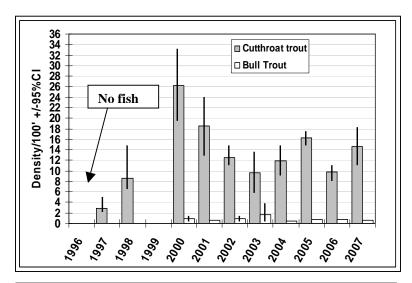


Figure 4. Densities for age 1 and older native salmonids in Cottonwood Creek at mile 12.0, 1996-2007.

trout densities have remained static at low densities (Figure 4). By contrast, fisheries at the middle Cottonwood Creek (mile 7.5) monitoring site show community-level decline in the area of livestock over-use (Figure 5).

Water temperature monitoring in lower Cottonwood Creek shows continued warming since 2001. Sentinel exposures near the mouth (mile 1.1) from 2006 and 2007 show a continuous high severity of whirling disease (mean grades of 3.96 and 4.25, respectively).

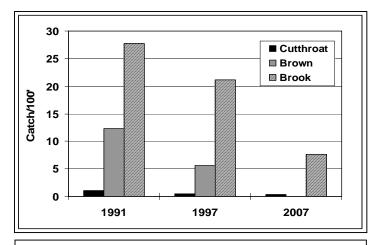


Figure 5. CPUE for salmonids in Cottonwood Creek at mile 7.5 in 1991, 1997 and 2007.

Enders Spring Creek Channel Reconstruction Project

WATER NAME: Enders Spring Creek (Blackfoot River)

DATA PROVIDED BY: Ron Pierce, FWP

FFI NUMBER: 009-08

STATUS: completed in fall 2008

Restoration objectives: Restore the spring creek to natural "C4-type" spawning channel, reduce water temperatures to level suitable for bull trout, reduce instream sediment levels, enhance habitat quality utilizing in-stream structures, vegetation and provide suitable substrate for spawning.

Project Summary: Enders Spring Creek is a heavily degraded 1st-order spring creek that enters the North Fork of the Blackfoot River at mile 6.3. Stream discharge was measured at 6.5 cfs on May 30, 2007.

Like other spring creek tributaries to the North Fork, Enders Spring Creek has a long-history of adverse human-related changes to salmonid habitat. These stem from past agricultural activities and include the loss of sinuosity; channel widening; and heavy sediment loading in pools and glides. Enders Spring Creek is the last major spring creek to the North Fork that requires active restoration.

Restoration will include two-miles of complete channel reconstruction similar to the Jacobsen Spring Creek project (*see* Jacobsen Spring Creek), and was completed in early fall of 2008. Like all other spring creeks restoration projects on the North Fork, ensuring compatible grazing strategies will be critical to the future success of this project.

Monitoring: In 2006 and 2007 in advance of channel reconstruction, we conducted a series of baseline studies that included fish population surveys at mile 0.5, and a habitat (channel) survey that also included water temperature, water chemistry, substrate and discharge measurements.

Fish population survey recorded primarily brook trout, brown trout, mountain whitefish at low densities and very low densities of bull trout. The habitat survey measured low sinuosity, high W/D ratios and bankfull widths ranging from 8-68'. Pre-project (2007) water temperature recorded maximum summer temperature of 60.1°F near the mouth. Although a Wolman pebble count at mile 0.1 identified a gravel-dominated (D75 = 68mm, D50= 31mm and D25=9mm) substrate in a representative riffle, heavy loading of fine sediment was noted in pools and glides.

Gold Creek Pool Development Project

WATER NAME: Gold Creek (Blackfoot River) DATA PROVIDED BY: Ron Pierce, FWP

FFI NUMBER: 004-96 STATUS: completed in 1997

Restoration objectives: Restore pool habitat and morphological complexity; restore thermal refugia for Blackfoot River native fish species.

Project Summary: Gold Creek is the largest tributary to the lower Blackfoot River, entering at mile 13.5. The majority (90%) of the Gold Creek watershed is industrial forest. Past harvest of riparian conifers combined with the actual removal of large wood from the channel reduced habitat complexity on the lower three-miles of Gold Creek. The result of this fish habitat simplification was low densities of age 1 and older fish. In 1996, we installed 66 habitat structures made of native material (rock and wood) constructing 61 new pools in the 3-mile section. Prior to restoration work, we established a baseline fish population survey section (mile 1.9) in the treated area for future

monitoring.

Monitoring: Gold Creek is a major spawning tributary to the lower Blackfoot River for bull trout, WSCT, rainbow trout, and brown trout. Resident brook trout also inhabit the drainage. Gold Creek's mainstem and confluence area provides thermal refugia for Blackfoot River bull trout during periods of river warming.

In 2006 and 2007, we continued to monitor 1) post-restoration fish

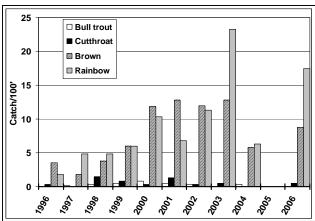


Figure 6. CPUE for age 1+ fish in Gold Creek at mile 1.9, 1996 – 2006.

population monitoring in the project area, 2) bull trout redds, and 3) water temperatures and whirling disease near the mouth. Fish population surveys show a 10-year upward trend in CPUE for fish >4.0" within the restoration project area (Figure 6). However, these samples identified consistently low bull trout densities, and in 2006 we failed to detect bull trout in the monitoring sites. Our bull trout redd counts identified only one redd in 2007 and none in 2006 compared to seven in 2005. Water temperature recordings at mile 1.9 show a nine-year warming trend. Whirling disease tests in 2006 and 2007 near the mouth of Gold Creek were negative.

Jacobsen Spring Creek Channel Reconstruction Project

WATER NAME: Jacobsen Spring Creek (Blackfoot River)

DATA PROVIDED BY: Ron Pierce, FWP

FFI NUMBER: 030-05

STATUS: Completed in 2007.

Restoration objectives: Maximize secondary instream productivity; maximize quality of shoreline rearing areas; restore spawning site potential by reducing levels of fine sediment in riffles to a level suitable for spawning; reduce summer water temperatures suitable for bull trout (<60°F); provide high quality pools with high level of complex cover; maximize use of existing channel belt-width and existing shoreline areas.

Project Summary: Jacobsen Spring Creek forms from two spring creeks that merge at mile 0.7 and generate a base-flow of 4-7cfs near the mouth (Figure 19). This small spring creek system enters the North Fork of the Blackfoot River at mile 4.7. According to landowner accounts, Jacobsen Spring Creek historically supported both bull trout and WSCT. Jacobsen Spring Creek was severely degraded due to historic grazing and timber harvest practices, the consequences of which include an over-widened stream channel, low sinuosity, elevated water temperatures and excessive sediment loading (Pierce et al 2006). However, early habitat investigations identified the spring creek as possessing the basic habitat components necessary for improved fisheries such as stable groundwater inflows, gravel substrate and a relatively dense riparian spruce forest that has potential to provide shade, complexity, and wood to the stream channel.

Between 2005 and 2007, the entire 17,220' of Jacobsen Spring Creek (both channels) was reconstructed. The project emphasized a deep and narrow channel with higher sinuosity (Figure 7), the inclusion of backwater and shoreline rearing areas, gravel in pool tail-outs, and the placement of instream wood and sod mats on the stream banks to facilitate recovery. The project also included shrub plantings and the adoption of livestock management changes consistent with project objectives.

| Channel measurements | Pre-restoration | Post-restoration | % change |
|--|------------------------------|-----------------------------|----------|
| Stream Channel Length | 3150 | 3800 | 20.6 |
| Sinuosity | 1.2 | 1.4 | 16.7 |
| Total # Pools | 19 | 58 | 205 |
| # Sampled Pools | 10 | 29 | 190 |
| Pool Frequency | 6.0 / 1000ft | 15.3 / 1000ft | 155 |
| # Pools Measured with LWD | 9 (90%) | 28 (97%) | 211 |
| Pool Length | 37 <u>+</u> 21 (14 - 79) | 21 <u>+</u> 6 (13 - 34) | 43 |
| Wetted Pool Surface Area | 858 <u>+</u> 626 (224 -1859) | 208 <u>+</u> 52 (112 - 299) | -76 |
| Maximum Pool Depth | 1.7 <u>+</u> 0.7 (0.9 - 3.3) | 3 <u>+</u> 0.4 (2 - 3.4) | 76 |
| Wetted Pool Width @ Max Depth | 20 <u>+</u> 10 (9 - 44) | 11 <u>+</u> 2 (7 - 14) | -45 |
| Wetted Width @ Riffle Crest | 24 <u>+</u> 12 (8 - 47) | 9 <u>+</u> 2 (7 - 14) | -62 |
| Bankfull Width @ Max Pool Depth | 21 <u>+</u> 10 (9 - 44) | 12 <u>+</u> 2 (9 - 19) | -43 |
| Bankfull Width @ Riffle Crest | 24 <u>+</u> 12 (8 - 47) | 11 <u>+</u> 2 (8 - 16) | -54 |
| Riffle Crest Depth | 0.6 <u>+</u> 0.2 (0.4 - 0.9) | 1 <u>+</u> 0.2 (0.5 - 1.5) | 67 |
| Residual Pool Depth | 1.1 <u>+</u> 0.7 (0.3 - 3) | 1.7 <u>+</u> 0.3 (0.8 -2.2) | 55 |
| All measurementsin standard (ft) units | <u> </u> | | |

Figure 7. Pre-and post restoration channel measurements for the lower 0.7 miles of Jacobsen Spring Creek

Monitoring: In 2006-07, we returned to our pre-project baseline monitoring locations and completed 1) a post-project habitat survey downstream of mile 0.7, 2) a fish population survey site (mile 0.6) established in 2005, and 3) water temperature monitoring site near the mouth.

At this early stage of post-project fisheries monitoring, fisheries have expressed no appreciable change (Figure 8); however, rainbow trout spawning (redds) were identified in Jacobsen Spring

Creek in the spring of 2007 and rainbow

alevins were present in constructed

backwater areas during the 2007 surveys. Mountain whitefish, absent from previous surveys, were also identified in the new channel in 2007. With summer temperatures now cooler than lower North Fork, Jacobsen spring creek should attract an increased level of bull trout use in the future (Figure 9).

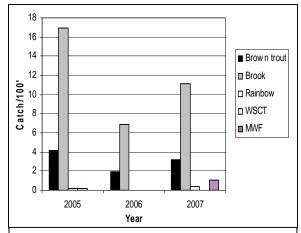


Figure 8. CPUE for salmonids in Jacobsen Spring Creek at stream mile 0.6, 2005-2007.

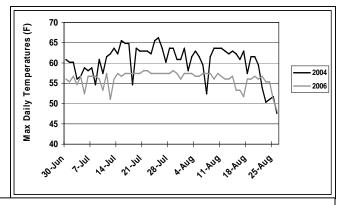


Figure 9. Pre (2004) and post-project (2006) max\min daily waters temperatures for Jacobsen Spring Creek near mouth, summer 2004 and 2006.

Kleinschmidt Creek Channel and Riparian Restoration Project

WATER NAME: Kleinschmidt Creek (Blackfoot River)

DATA PROVIDED BY: Ron Pierce, FWP

FFI NUMBER: 044-99, 031-05

STATUS: Restoration projects completed in 1991, 2001, and 2006.

Restoration objectives: Reduce whirling disease infection levels; restore stream channel morphology for all life stages of trout; increase recruitment of trout to the Blackfoot River; and restore thermal refugia and rearing areas for North Fork Blackfoot River bull trout.

Project Summary: Kleinschmidt, a spring creek tributary with a base flow of \sim 9 cfs, joins with Rock Creek at mile 0.1 before entering the North Fork of the Blackfoot River at mile 6.2. Kleinschmidt Creek has a long history of stream degradation involving livestock over-use and channel alterations related to instream rock dams, undersized culverts and highway channelization. Restoration of Kleinschmidt Creek began in 1991, and expanded substantially in 2001 with 6,250' of stream reconstructed to a longer, narrower, deeper and more sinuous channel. The work has reduced maximum water temperatures from a high of \sim 70° F to <60° F (Pierce et al 2006). In 2006 restoration continued with \sim 600' of channel reconstruction and riparian grazing changes in the upper-most perennial section of stream.

Monitoring: During the 2006 and 2007, we resurveyed at two locations (mile 0.5 and 0.8) of lower Kleinschmidt Creek established in 1998 prior to channel reconstruction. These sites were established to assess. restoration techniques involving the placement of large instream wood into E4-type channels. We placed no instream wood in the reconstructed channel at mile 0.5, whereas the rest of the channel, including the mile 0.8 survey site, included instream wood placements.

Both sites show higher densities of age 1 and older brown trout compared to the pre-project

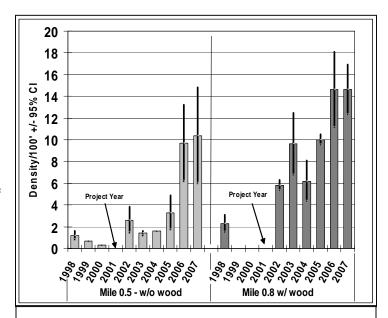


Figure 10. Estimated densities of age 1 and older brown trout in two sections of Kleinschmidt Creek, 1998-2007.

periods; however the section with wood has continuously recorded higher brown trout densities (Figure 10). WSCT and bull trout were not detected in the two monitoring sections between 1998 and 2003; however both native species were consistently identified in very low densities in the section with wood (mile 0.8) in recent years.

Lincoln Spring Creek Channel Reconstruction Project

WATER NAME: Lincoln Spring Creek (Blackfoot River)

DATA PROVIDED BY: Ron Pierce, FWP

FFI NUMBER: 012-07

STATUS: Completed in summer 2008

Restoration objectives: Improve overall habitat conditions, improve spawning and rearing habitat for salmonids, eliminate fish passage barriers, and improve water quality conditions.

Project Summary: Lincoln Spring Creek is a large spring creek tributary to Keep Cool Creek, which enters the Blackfoot River at mile 105.2. This 1st-order, low-gradient spring creek is ~6.3 miles in length (Figure 23) and originates from an alluvial aquifer under the Lincoln Valley and generates variable base-flow that seasonally rises and falls with the aquifer. The stream flows west through private ranchland and the town of Lincoln before entering Keep Cool Creek at mile 0.6. It is primarily a gravel based stream with a surrounding spruce riparian over-story. Fisheries-related impairments include irrigation practices, heavy livestock grazing and residential impacts and undersized culverts. The activities have suppressed riparian vegetation and contribute to an over-widened and shallow stream channel, fine sediment loading and generally simplified fish habitat.

The Blackfoot Cooperators led by BBCTU are currently reconstructing the upper ~8,000' of Lincoln Spring Creek (mile 2.9 and 4.6). Specific restoration improvements include a more narrow and deepening channel with increased stream sinuosity, placement of instream wood, re-vegetate stream banks, removal of three undersized culverts and irrigation ditch screening. The project hopes to benefit salmonids by reducing

temperature and sediment levels and restoring movement corridors.

Monitoring: Based on historical accounts, Lincoln Spring Creek once supported bull trout and WSCT. In 2007, we conducted a prerestoration fish population survey at mile 2.8 in Lincoln Spring Creek (Figure 11). Sampling recorded a brook and brown trout salmonid community with sculpin. Native salmonids were not detected in this or previous Lincoln Spring creek surveys.

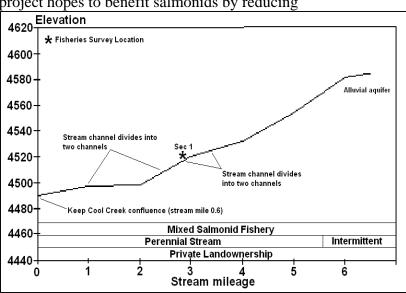


Figure 11. Longitudinal profile for Lincoln Spring Creek.

McCabe Creek Restoration Project

WATER NAME: McCabe Creek (Blackfoot River)

DATA PROVIDED BY: Ron Pierce, FWP FFI NUMBER: 038-97, 031-98, and 018-00

STATUS: Completed in 2002

Restoration objective: Restore instream flows and habitat conditions for bull trout and WSCT. Eliminate entrainment of WSCT to irrigation ditches

Project Summary: McCabe Creek, a cold basin-fed tributary to lower Dick Creek, enters at stream mile 3.8 with a base flow of ~4 cfs. In lower reaches, McCabe Creek passes through a beaver-influenced wetland bog before entering Dick Creek, a lower tributary to Monture Creek. McCabe Creek has a long history of adverse fisheries impacts related to channel alterations and agricultural activities. These include intensive riparian grazing, physical alterations to the channel, poorly designed road crossings, chronic dewatering, and fish losses to irrigation ditches.

A comprehensive restoration project for McCabe Creek began in 1999 and continued through 2002. This project: 1) consolidated four irrigation ditches into one pipeline and screened the intake; 2) converted flood to sprinkler irrigation thereby enhanced stream flows by 3-5cfs; 3) restored habitat conditions including the placement of instream wood and shrub plantings along 1/2 mile of stream; 4) implemented grazing changes and developed off-stream livestock water; and 5) replaced a county road culvert with an open-bottom box culvert. Benefits to fish population relate to increasing stream flows, reducing water temperatures in Dick Creek, eliminating WSCT losses to ditches, and restoring habitat complexity to a damaged stream channel.

Monitoring:

McCabe Creek is a WSCT dominated stream, with brook trout present in lower stream reaches. Due to cool summer temperatures, McCabe Creek likely supported bull trout historically. In 1999, prior to restoration, we established a fish population survey section in a degraded section of stream (mile 2.2), an area of low habitat complexity and chronic low flows.

In 2006, we continued to monitor fisheries at mile 2.2 (Figure 12). Both WSCT and brook trout (age 1 and older) have increased in project area compared to the pre-project (1999) condition. Less encouraging is an increase in brook trout at the monitoring site.

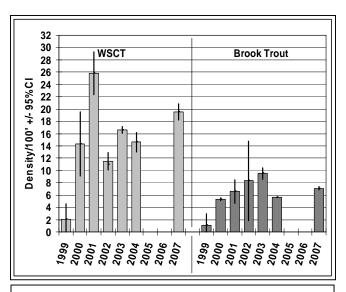


Figure 12. Densities of age 1 and older fish in McCabe Creek at mile 2.2, 1999-2007.

Murphy Spring Creek Fish Screen Project

WATER NAME: Murphy Spring Creek (Blackfoot River)

DATA PROVIDED BY: Ron Pierce, FWP

FFI NUMBER: 011-06 STATUS: Completed in 2006

Restoration objectives: Restore habitat conditions suitable to WSCT and juvenile bull trout; prevent irrigation ditch losses; maintain minimum instream flows and provide rearing and recruitment for fluvial bull trout and cutthroat trout to the North Fork.

Project Summary: Murphy Spring Creek, a small WSCT dominated tributary, originates on the north side of Ovando Mountain and flow six miles south and enters the North Fork at mile 9.9. Murphy Spring Creek has a history of irrigation impacts and fish passage problems. Irrigation problems involve chronic dewatering and entrainment of WSCT to the Murphy ditch at mile 1.8. Fish passage problems involved an undersized culvert at mile 0.5 and the defunct condition of the Murphy diversion. The culvert reduced the upstream movement of juvenile bull trout from the North Fork, while the diversion reduced downstream movement of WSCT from the headwaters to the North Fork through dewatering and entrainment.

The Murphy Spring Creek restoration project began in 1998 with the installation of a new diversion fitted with a Denil fish ladder. In 2000, we replaced the culvert with a larger baffled culvert designed to allow the upstream movement of YOY bull trout. In 2004-05, the Blackfoot Cooperators expanded restoration actions by developing an instream flow agreement that granted habitat maintenance flows as well as a 2.2 cfs minimal instream flow in Murphy Spring Creek. In 2006, a Coanda fish screen was placed in a diversion as a measure to eliminated losses of WSCT.

Monitoring:

Fish population surveys conducted in 2006 and 2007 show a modest increase in numbers for all salmonids. Prior to 2001, bull trout were absent from this location. Brook trout densities have also increased at this site (Figure 13).

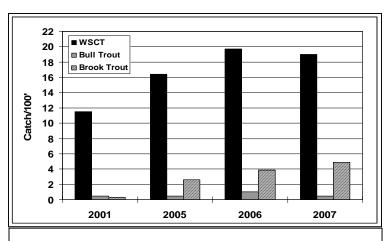


Figure 13. CPUE for salmonids in Murphy Spring Creek at mile 0.6, 2001-2007.

Nevada Spring Creek Channel Reconstruction Project

WATER NAME: Nevada Spring Creek (Blackfoot River)

DATA PROVIDED BY: Ron Pierce, FWP FFI NUMBER: 033-98, 034-98, 035-98, 036-98

STATUS: Ongoing

Restoration objectives: Restore habitat suitable for cold-water trout; improve downstream water quality, and reduce thermal stress in Nevada Creek and the Blackfoot River.

Project Summary: Nevada Spring Creek, a tributary of lower Nevada Creek, originates from an artesian spring and flows through agricultural lands to its junction with Nevada Creek at mile 6.2. The spring source produces between six and nine cfs. Nevada Spring Creek is joined near the source by Wasson Creek, a small, basin-fed tributary that brings an additional base flow of approximately two cfs during the non-irrigation season. Water temperatures at the artesian source are a constant year-around 44°F.

Restoration of Nevada Spring Creek has been ongoing for several years. A habitat restoration project for the entire 4.2 miles of Nevada Spring Creek was completed between 2001 and 2004. The project entailed the complete reconstruction of Nevada Spring Creek, riparian grazing changes, instream flow enhancement, wetland restoration and shrub plantings. Prior to restoration, summer water temperatures in the lower portion of Nevada Spring Creek exceeded >75°F due in part an over-widened channel. This warming and agricultural runoff from adjacent lands contributed to water quality degradation, and created unsuitable habitat conditions for coldwater salmonids in the lower portion of Nevada Spring Creek. A complete before and after summary of channel measurements is located in a previous monitoring report (Pierce et al. 2006).

Monitoring: Prior to channel restoration, Nevada Spring Creek supported low densities of brown trout in upper reaches and nongame species (redside shiners, northern pikeminnow, and largescale sucker) in lower reaches (Pierce et al 2002). WSCT were historically abundant in Nevada Spring Creek based accounts by a long-term landowner.

In 2006 and 2007, we continued post-project fish population monitoring at two sites (mile 3.5 (upper site near the source) and 1.1 (lower site)), and water

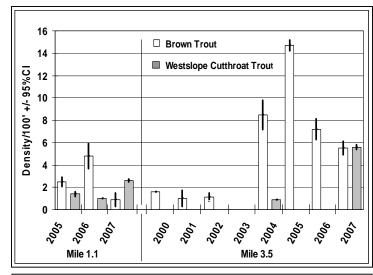


Figure 14. Densities for age 1 and older salmonids at two locations on Nevada Spring Creek, 2000-07.

temperatures and whirling disease monitoring near the mouth.

Near the spring source, densities of age I and older brown trout have recently declined; however, WSCT densities show a large recent increase (Figure 14). The brown trout decline appears to relate to a reduction in juvenile recruitment. By contrast, the sharp increase in WSCT densities coincides

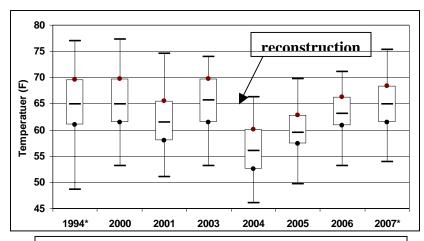


Figure 15. July water temperatures for Nevada Spring Creek near the mouth, 1994, and 2000-2007.

with upstream restoration and the screening of fish from two upstream irrigation ditches in Wasson Creek (see Wasson Creek section).

Water temperature monitoring near the mouth shows recent increases in water temperature from 2004 through 2007 with temperatures now approaching pre-project levels (Figure 15). These increases began one year after channel reconstruction and result from loss of cooler spring water to off-channel wetland cells. In 2007, the warming exceeded >75°F. Options to correct to this problem are now being examined. Whirling disease monitoring in 2006 found a mean 1.97 grade infection compared to 2.2 in 2005.

Pearson Creek Habitat Restoration Project

WATER NAME: Pearson Creek (Blackfoot River) DATA PROVIDED BY: Ron Pierce, FWP

FFI NUMBER: 052-99, 052-00

STATUS: Completed

Restoration objectives: Improve status of WSCT population and increase recruitment of fluvial WSCT to the Blackfoot River.

Project Summary: Pearson Creek is a small 2nd order tributary to Chamberlain Creek with a base-flow of one cfs. Pearson Creek has a history of channel alterations and adverse irrigation and riparian land management (grazing and timber harvest) practices in its lower two-miles of channel. Beginning in 1994, Pearson Creek has been the focus of a holistic restoration project involving channel reconstruction and instream habitat work, instream flow enhancement (water leasing), conservation easements and riparian grazing changes. Additional riparian grazing improvements completed in 2006 included riparian corridor fencing for the lower two miles of stream, off-stream water developments and armoring a road crossing.

Monitoring: Pearson Creek is a fluvial WSCT spawning stream connected to the Chamberlain Creek WSCT population. In 2006 and 2007, we continued fish population monitoring at two sites in lower Pearson Creek. The upstream site (mile 1.1) was established in 1999 prior to instream restoration activities. Following an initial increase between 1999 and 2000, age 1 and older WSCT have remained static at higher densities. In 2005, we established the downstream site (mile 0.5) following the degradation of stream banks by cattle. Fish population sampling

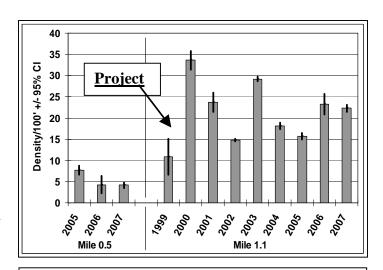


Figure 16. Densities of age 1 and older WSCT in Pearson Creek at miles 0.5 and 1.1, 1999-2007.

results for both sites are summarized in Figure 16.

Poorman Creek Channel Restoration Project

WATER NAME: Poorman Creek (Blackfoot River)

DATA PROVIDED BY: Ron Pierce, FWP

FFI NUMBER: 052-00, 012-01, 046-02, 020-03, 036-06, 016-07

STATUS: Ongoing

Restoration objectives: Improve riparian habitat conditions and enhance instream flows; restore migration corridors; improve recruitment of native fish to the Blackfoot River.

Project Summary: Poorman Creek, one of the larger tributaries from the Garnet Mountains, enters the Blackfoot River at river mile 108. Hardrock and placer mining, irrigation dewatering, fish losses to ditches, channel instability, excessive riparian grazing pressure, subdivision impacts and multiple undersized culverts, have impacted Poorman Creek.

Beginning in 2002 and continuing through the present, a comprehensive restoration projects was implemented on lower Poorman Creek. Restoration projects involved instream flow enhancement and ditch screening through flood-to-sprinkler irrigation conversion, culvert to bridge replacements and riparian grazing changes (corridor fencing, off-stream water) and shrub plantings. Lower Poorman Creek is now entering the passive recovery phase. The recovery of riparian plant communities and improved channel stability now hinges on the continuation of compatible grazing practices, a process expected to take several years. Several upstream culverts were also recently

replaced with structures that allow fish passage on the Stemple Pass County Road through the combined assistance of the Blackfoot Cooperators.

Monitoring: Poorman Creek supports genetically pure WSCT, brown trout and brook trout, and is one of only two known Garnet Mountain stream that still supports bull trout reproduction. Native fish densities increase in the upstream direction while non-native fish occupy lower Poorman Creek.

In 2006-07, we repeated fish population surveys at two sites (mile 1.3 and 1.5) in lower Poorman Creek (Figure 17). In 2001, these sites were established up-and downstream of active irrigation diversion and prior to flow enhancement and passive restoration actions. Recent survey results suggest an initial favorable population response for brown trout and WSCT (mostly age 0 fish) up-and downstream of the irrigation conversion project area.

Water temperature and whirling disease monitoring was conducted in 2007 at mile 2.2. Whirling disease identified a

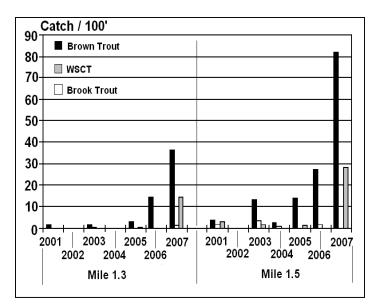


Figure 17. CPUE for fish in Poorman Creek at two locations, 2001-2007.

sharp increase in the severity of whirling disease with a mean grade infection of 4.69 compared to 0.78 in 2004.

Rock Creek Ford to Culvert Conversion Project

WATER NAME: Rock Creek (Blackfoot River) DATA PROVIDED BY: Ron Pierce, FWP

FFI NUMBER: 034-07

STATUS: Completed in spring 2008

Restoration objectives: Restore migration corridors for native fish; restore natural stream morphology to improve spawning and rearing conditions for all fish using the system.

Project Summary: Rock Creek, a basin-fed stream over most of its length, receives significant groundwater inflows downstream of mile 1.6. Rock Creek is the largest tributary to the lower North Fork of the Blackfoot River, but has been degraded over

most of its 8.2-mile length due to a wide range of past channel alterations and riparian management activities (Pierce 1990; Pierce et al. 1997, 2006). Rock Creek has also been the focus of continued restoration since 1990. Restoration actions involved working with 13 separate landowners on grazing improvements, instream flow enhancement, and channel reconstruction and revegetation.

"Active" restoration is now completed over the entire length of Rock Creek and its primary tributaries, the South Fork of Rock Creek, Salmon Creek and Dry Creek. From this time forward, project success hinges on the ability of all cooperators to manage instream flows and livestock in riparian areas, while allowing the passive re-colonization of woody riparian plants. Recovery of riparian areas, including plant communities, will take many years.

Monitoring: Rock Creek supports a mixed salmonid community. Rock creek provides spawning of brown trout and rainbow trout in lower reaches, a resident brook trout population, limited bull trout rearing and a migration corridor for fluvial WSCT to headwater areas.

In 2006 and 2007, we continued to monitor fish populations in lower Rock Creek (mile 1.6) where the stream was reconstructed in 1999. We also resurveyed fish populations at three upstream sites (miles 3.9,

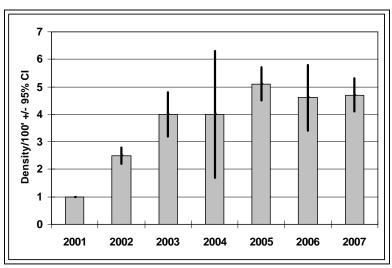


Figure 18. Densities of age 1 and older brown trout in Rock Creek at mile 1.6, 2001-2007.

6.4 and 7.5) established in 1994 or 1996. We also monitored water temperatures at a site established upstream of the gaining reach (mile 1.7) to identify whether restoration actions have influenced water temperature conditions across Kleinschmidt Flat.

Following a period of increase, fish population surveys in lower Rock Creek (mile 1.6) show a stable brown trout-dominated community with no significant changes in densities in the last few years (Figure 18). At this site, bull trout were recorded in 2006 for the first time since 2001. Surveys at the three upstream monitoring sites recorded low densities of WSCT and brown trout at all three survey locations. Brook trout were found at all sampling locations. In 2007, we identified moderate densities of age-0 *Oncorhynchus* (presumed WSCT) in moderated densities at the mile 6.4 sampling location.

July 2007 water temperatures at mile 1.7 show continued high water temperatures problems (>80°F) on Kleinschmidt Flat. These temperatures clearly demonstrate the need for the continued passive recovery of woody plants along the channel.

Snowbank Creek Diversion Modification Project

WATER NAME: Snowbank Creek (Blackfoot River)

DATA PROVIDED BY: Ron Pierce, FWP

FFI NUMBER: 025-08 STATUS: Completed

Restoration objectives: Restore migration corridor for native fish; enhance instream flows; eliminate loss of bull trout and WSCT to irrigation ditch; improve recruitment of native fish to Blackfoot River.

Project Summary: Snowbank Creek is a 1st order tributary that flows 4.4 miles through the Helena National Forest and enters Copper Creek at mile 5.9. Snowbank Creek was identified as fisheries impaired in 2003 during an assessment of a defunct diversion at mile 0.4. The Snowbank diversion was constructed in 1962 to divert water to create a put-and-take fishery at Snowbank Lake. We identified fisheries impairments in lower Snowbank Creek to include: 1) native fish entrainment from a diversion to Snowbank Lake; 2) fish passage problems at the diversion and a culvert near the mouth; 3) dewatering below the diversion; and 4) the lack of a legitimate water right that would allow the legal use of Snowbank Creek water for Snowbank Lake (Pierce et al 2004, 2006). Because of the water right problem, the diversion to Snowbank Lake was closed in 2005. In 2007, the USFS obtained a water right that allows the filling of Snowbank Lake. This right provides for restored fish passage, fish screening at the diversion and a minimal instream flow of 4 cfs in lower Snowbank Creek during base-flow periods.

Monitoring: In August 2006 and 2007, we continued fish population surveys near the mouth (mile 0.1) and up-and downstream of the diversion (located at mile 0.4) at monitoring sites established in 2003. Our surveys identify both WSCT and bull trout densities have increased sharply with enhanced stream flows (Fig.19). Juvenile bull trout absent from original surveys have now recolonized lower Snowbank Creek. Sampling above the diversion also recorded higher YOY densities for both native species, in

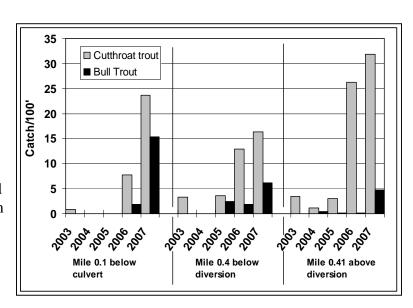


Figure 19. CPUE for native fish at three locations on Snowbank Creek, 2003 - 2007.

addition to finding an adult bull trout that negotiated its way passed the diversion. The presence of adult bull trout during the pre-spawning period and YOY above the diversion suggests bull trout reproduction may be occurring.

Warren Creek Channel Restoration Project

WATER NAME: WarrenCreek (Blackfoot River) DATA PROVIDED BY: Ron Pierce, FWP

FFI NUMBER: 036-00 STATUS: Completed

Restoration Objectives: Restore riparian vegetation and stream habitat for all life stages of trout; improve spawning and rearing conditions; increase recruitment of trout to the middle Blackfoot River; moderate the influence of whirling disease.

Project Summary: Warren Creek, a small tributary to the middle Blackfoot River, originates on Ovando Mountain and flows 12 miles southwest through knob-and-kettle topography to its confluence with the Blackfoot River at rm 50. Warren Creek water is used for irrigated hay production and livestock watering. Irrigation causes the middle section of Warren Creek to dewater, although the lower section gains inflow from springs and maintains perennial base-flows of 3-5 cfs. Some riparian areas in mid-to-lower Warren Creek were cleared, heavily grazed, dredged and historically straightened in some cases with dynamite. These actions all contribute to extensive degradation of salmonid habitat over the length of Warren Creek.

Since 1995, Warren Creek has been the focus of extensive restoration actions. The actions involve removal of several streamside corrals, implementation of grazing plans, shrub planting, several miles of channel reconstruction, instream flow enhancement near the mouth, wetland restoration and the enrollment of private landowners in conservation easement programs. In 2006 a re-entry into a channel reconstruction project (between mile 5.1 and 6.8) was needed to correct channel incision problem in a newly constructed segment of Warren Creek.

Monitoring: In 2006 and 2007, FWP continued to monitor fish populations at five locations (miles 8.2, 6.7, 3.6, 2.1 and 1.1), all in areas of previous restoration actions (Figure 20).

The mile 8.2 monitoring site was established in 1995 to monitor fish population response to a riparian grazing project. Since grazing exclusions were put into effect, the stream has evolved from an "F" channel to a more stable "E" channel and fish population densities have increased in response to favorable habitat changes. Monitoring at this site shows a high level of success.

Fish population surveys conducted at mile 6.7 includes two years of pre-restoration baseline (2003 and 2004) and three years of post-restoration monitoring (2005-2007). Sampling in 2006 revealed very low densities of brook trout, and in 2007 we found no

fish within the monitoring section. During the 2007 fish population survey, cattle grazing impacts were observed in this project area. Thus, this section of Warren Creek continues to suffer degradation to the banks, vegetation and channel despite attempts at restoration.

The three downstream monitoring sites (mile 3.6, 2.1 and 1.1) are in an area of channel reconstruction and grazing enclosures completed in 2000. Fish populations at these sites have remained generally static; however, we recorded a recent decline in densities at mile 2.1, due perhaps to channel dewatering caused by beaver. We continue to observe suspected clinical signs of whirling disease (opercular deformities) in a high percentage of sampled brook trout throughout Warren Creek.

Water temperature monitoring at mile 1.1 suggest Warren Creek is warming with summer temperatures (>75°F) in exceeding levels considered stressful to salmonids (Figure 21). These results identify a need to establish woody species and/or identify irrigation-related options to cool the stream.

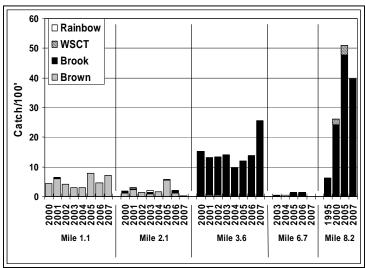


Figure 20. CPUE for salmonids at five sites in Warren Creek, 2000-2007.

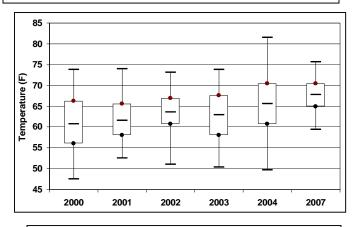


Figure 21. July water temperatures for lower Warren Creek (mile 1.1), 2000-2007.

Clark Fork River Drainage

Upper Willow Creek Channel Restoration Project

WATER NAME: Upper Willow Creek (Clark Fork River)
DATA PROVIDED BY: Mark Lere and George Liknes, FWP

FFI NUMBER: 022-05, 019-06 STATUS: Completed in 2007

Restoration Objectives: The goal of the Upper Willow Creek Restoration Project was to restore a nearly 2-mile reach of degraded stream channel and to protect the restoration effort from future adverse land use activities for a minimum of 20 years.

Project Summary: Upper Willow Creek (Granite County) is reportedly the most important cutthroat spawning stream in the upper Rock Creek drainage. The stream is severely degraded and incised due to previous agricultural practices. This project included restoring about 6500 ft of stream. Restoration included reconstruction of the channel, installation of natural habitat features, rebuilding of stream crossings and irrigation structures to a more fish friendly design, and comprehensive revegetation of riparian areas.

This completed project restored the dimension, pattern and profile of 9,500 feet of the altered reach by constructing a more narrow and deeper channel that meandered through the floodplain for approximately 12,700 feet. The project increased channel length by approximately 34% and reconnected the channel to the flood plain.

In addition to restoration of the channel form, the project restored the riparian vegetative community by transplanting approximately 400 live willow clumps along the newly constructed channel, installing approximately 12,000 willow sprigs obtained from nearby sources within the drainage along the stream margin, and entering into a project agreement with the landowners stipulating that the riparian corridor will be excluded from grazing for a minimum of 15 years, followed by careful riparian management for a minimum of 5 years thereafter.

Monitoring: Fish population estimates for brown trout (*Salmo trutta*) and rainbow trout X westslope cutthroat hybrids (*Oncorynchus mykiss X Oncorhyncus clarki lewisi*) are shown in Figure 22. Capture efficiencies typically were lower during 2007 than 2006, resulting in mostly wider confidence intervals around the point estimates. Nonoverlapping confidence intervals were considered statistically significant for this report. Comparisons of trout abundance between sections, standardized to 1,000 feet, indicate that, at least in the short term, habitat quality may not have been significantly improved as a result of the restoration work. However, salmonid populations have been shown to be dynamic and natural fluctuations in abundance can be large (Platts, Nelson 1988). Two years of abundance data simply are not adequate to assess the potential for changing population trends as a result of this habitat restoration effort.

A metric for abundance not influenced by natural population variation is the measure of the quantity of habitat. For this restoration project, the quantity of habitat was increased by 34% in terms of stream length. Assuming habitat quality was not degraded as a result of this habitat restoration effort, fish abundance likely has increased in proportion to stream length.

Other fish species collected while sampling included two longnose suckers (*Catostomus catostomus*) during 2006 and a single brook trout (*Salvelinus fontinalus*) during 2007.

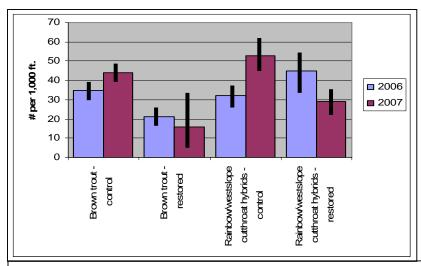


Figure 22. A comparison of estimated numbers of trout greater than 75 mm in total length between a control and restored reach of Upper Willow Creek, Montana. Bars represent 95% confidence intervals

Jefferson River Drainage

Sappington Spring Creek Spawning Channel Project

WATER NAME: Sappington Spring Creek (Jefferson River)

DATA PROVIDED BY: Ron Spoon, FWP

FFI NUMBER: 024-2002

STATUS: Completed in fall 2005

Restoration Objectives: To provide spawning habitat for Jefferson River rainbow and

brown trout.

Project Summary: Sappington Spring (Gallatin County) enters the Jefferson River near the town of Willow Creek. This spring has the potential to provide spawning habitat for Jefferson River rainbow and brown trout but the outlet was presently perched about 4 feet above the river. This project involves improving habitat within the spring creek, lengthening the channel by about 1,200 ft, and re-connecting the spring creek with the river to allow Jefferson River fish to enter the spring.

Monitoring: One brown trout redd was observed soon after construction in 2005 and five redds were observed in 2006. No rainbow trout redds were observed in spring 2006. Rainbow trout eggs from Willow Springs were imprinted in 2006 and 2007, and moderate abundance of juvenile brown and rainbow trout was observed in the fall CPUE survey.

Willow Springs Creek Spawning Habitat Enhancement Project

WATER NAME: Willow Springs Creek (Jefferson River)

DATA PROVIDED BY: Ron Spoon, FWP

FFI NUMBER: 034-04

STATUS: Completed in spring 2005

Restoration Objectives: To improve spawning habitat for Jefferson River resident rainbow trout.

Project Summary: Willow Spring Creek (Jefferson County), located on the Joe Adams property, is an important spawning stream for Jefferson River rainbow trout. A scarcity of suitable spawning sites is presently limiting the fishery. Spawning habitat was improved by importing gravel into the spring creek as well as into several smaller tributaries. The project also includes channel improvements and riparian fencing. About 4.500 ft of channel were treated.

Monitoring: Initial

habitat improvement took place in 1987 and additional improvements were made in April 2005. No rainbow trout were observed in this tributary in the mid-1980's, and the first spawning took place in 1991 (three years after imprinting rainbow trout from Hell's Canyon Creek). Fry production after habitat improvement and imprinting was significantly improved by the project, and an increase in the number of

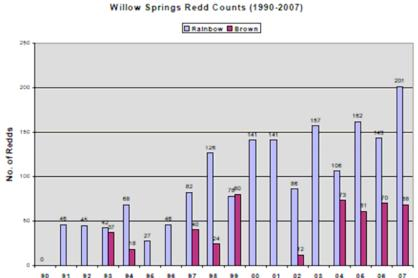


Figure 23. Brown and rainbow trout redd counts in Willow Springs from 1990 to 2007.

rainbow trout residing in the Jefferson River near Willow Springs was observed throughout the 1990's. Redd counts for rainbow trout spawning in Willow Springs show a progressive increase since 1991 (Fig. 23) and a general increase in juvenile rainbow trout accompanied the increased number of redds (Fig. 24).

The abundance of age 0 rainbow trout frequently exceeded 3.0 fish per 100 seconds, which was among the highest density of all tributaries surveyed. Four years of egg collection (approximately 10,000 eggs per year) from the Willow Springs spawning run (2004 –2007) have not impacted juvenile rainbow trout abundance based on CPUE result (Figure 24).

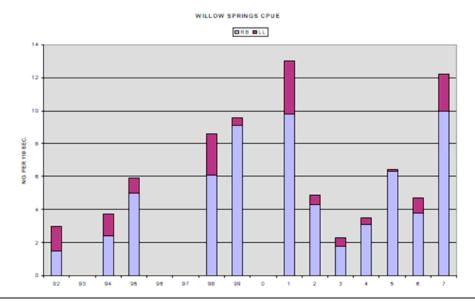


Figure 24. Brown and rainbow trout CPUE trend in Willow Springs (1992-2007).

Antelope Creek Channel Restoration Project

WATER NAME: Antelope Creek (Jefferson River)

DATA PROVIDED BY: Ron Spoon, FWP

FFI NUMBER: 001-05

STATUS: Completed in winter 2005.

Restoration Objectives: To increase recruitment of brown and rainbow trout in the Jefferson River.

Project Summary: Antelope Creek (Madison/Jefferson Counties) enters the Jefferson River about 2 miles upstream from Sappington Bridge. The Jefferson supports populations of brown and rainbow trout and is judged by fishery biologists to be recruitment limited. This project involved restoration of approximately 5,400 ft. of Antelope Creek and occurred immediately upstream from its confluence with the Jefferson River. The project included building approximately 1,000 ft of new meandering channel where the stream had previously been channelized; narrowing and deepening portions of the channel to improve sediment transport and create better habitat; redesign of channel geometry including construction of additional pools and installation of bed control structures to beneficially influence scour; water conservation resulting from replacement of an existing diversion structure with a more efficient center pivot system; and riparian fencing that created a 70-acre riparian pasture. Grazing will be managed to protect the investment in restoration.

Monitoring: Channel reconstruction and the elimination of an irrigation canal occurred in fall/winter of 2005. Five brown trout redds were observed in the project area in 2006.

Parson's Slough Spawning Habitat Enhancement Project

WATER NAME: Parson's Slough River (Jefferson River)

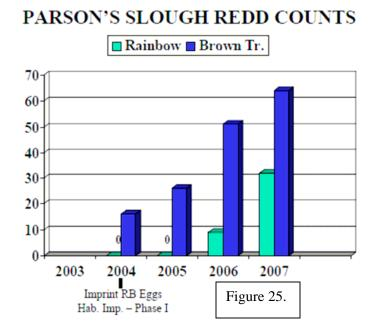
DATA PROVIDED BY: Ron Spoon, FWP

FFI NUMBER: 013-05 STATUS: Completed in 2007

Restoration Objectives: To increase spawning habitat for Jefferson River resident brown and rainbow trout.

Project Summary: Lower Parson's Slough (Madison County) enters the Jefferson River near Waterloo. The Jefferson supports a mixed salmonid fishery and spawning is limited to due dewatering and a lack of suitable tributaries. This project involved construction of a 2,000 ft. spawning channel that will receive irrigation return flow from Parson's Slough during the spawning and incubation season for brown trout.

Monitoring: Habitat improvement and imprinting rainbow trout eggs resulted in the first juvenile rainbow trout observed in this spring creek in 2004. Successful imprinting of rainbow trout eggs from Willow Springs in 2006 resulted in one of the highest catch rates of juvenile rainbow trout observed in any tributary surveyed in the Missouri River and Jefferson River. Additional habitat improvement was conducted during 2007 in Parson's Slough using funds from FFIP and other sources. The



trend for brown trout is positive, and rainbow trout returning to Parson's Slough after imprinting was first documented in 2006 (Fig. 25).

Judith River Drainage

South Fork Judith River Fish Passage Barrier Project

WATER NAME: South Fork Judith River (Judith River)

DATA PROVIDED BY: Dave Moser, FWP

FFI NUMBER: 027-03 STATUS: Completed 2006

Restoration Objectives: The South Fork Judith River (Judith Basin County), particularly in its upper reaches, supports a nearly genetically pure population of westslope cutthroat trout. A major cause for the decline of cutthroat populations throughout the west is hybridization with rainbow trout and competition from other non-natives such as brook trout. This project involved construction of a relatively large barrier that will protect cutthroat in the upper 25 miles of the drainage.

Project Summary: In 2006, 2007, and 2008 hybrids and brook trout were suppressed from approximately 16 miles of the mainstem South Fork and tributaries (Smith, Cross, Russian, Bluff Mountain, Cabin, and Deadhorse creeks). Approximately 15,000 fish were removed. In 2007 approximately 5,000 hatchery westslope cutthroat trout (Anaconda M012) were stocked in the mainstem South Fork. In 2008, 15,000 WCT were stocked, 12,000 in the mainstem SF and, 1,000 in Smith Creek and 3,000 in Cabin Creek. Stocking will continue for at least three more years. The aim of the stocking is to swamp out the bulk of the remaining introgression in the lower and mid SF drainage. The upper reaches of the SF and its headwater tributaries contain slightly introgressed WCT. The goal is to maintain the SF fishery above the barrier at > than 95 % purity.

Monitoring: Project is still ongoing.

Marias River Drainage

<u>Tiber Reservoir Perch Habitat Project</u>

WATER NAME: Tiber Reservoir (Marias River) DATA PROVIDED BY: Dave Yerk, FWP

FFI NUMBER: 060-98, 044-06, 039-07

STATUS: Continuing

Restoration Objectives: To increase yellow perch recruitment in Tiber Reservoir which is currently limited by a lack of structure for spawning and rearing.

Project Summary: This project involves placement of weighted Christmas tree reefs in known spawning areas located in the Willow Creek Arm. Nearly 700 Christmas tree

structures were placed at four locations in the Willow Creek Arm of Tiber Reservoir on March 1, 2008. Great Falls Chapter of Walleyes Unlimited and North Middle School Fishing Club provided volunteer help in deploying the structures.

Monitoring: Follow-up evaluation of this habitat project included ongoing forage fish production monitoring. Forage fish monitoring was completed on Tiber Reservoir from August 18-21, 2008, using a 100- x 10-foot beach seine with 0.25-inch mesh. Sixty-two standardized sites were sampled and catches were identified and enumerated by species. Eight different fish species totaling 24,590 individuals were sampled. Fish species sampled included yellow perch, walleye, northern pike, spottail shiner, emerald shiner, common carp, lake chub and white sucker. Catch-per-unit-effort (CPUE) of spottail shiners was highest at 296.18 per seine haul, followed by common carp at 50.73 and white sucker at 25.94. CPUE of yellow perch, the target species of this project, was 11.06 and showed no measurable increase or decline from recent years (Figure 26).

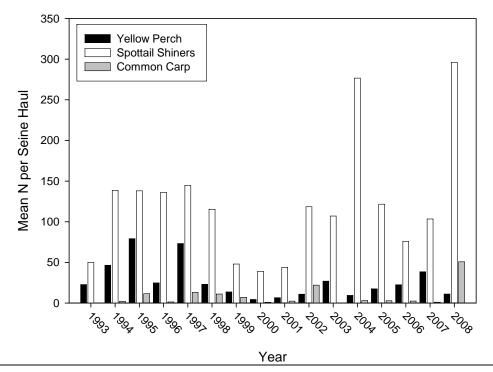


Figure 26. Mean number of forage fish sampled in beach seine hauls in Tiber Reservoir, Montana, 1993 - 2008.

Further monitoring of this reservoir habitat project was attempted on May 3, 2008, when six members of the Electric City Dive Club out of Great Falls used SCUBA gear to visually inspect the structures for the deposition of yellow perch egg skeins. Diving conditions were very difficult during these efforts; water clarity was minimal and cold water temperatures limited the amount of time the divers could stay in the water. No egg skeins were observed on the structures, but these efforts were not conclusive because of the poor conditions.

Missouri River Drainage

Deep Creek Off-Channel Livestock Water Project

WATER NAME: Deep Creek (Jefferson River)
DATA PROVIDED BY: Ron Spoon, FWP

FFI NUMBER: 007-04 STATUS: Completed in 2005.

Restoration Objectives: To improve spawning habitat for Missouri River resident rainbow trout.

Project Summary: Portions of Deep Creek (Broadwater County) located on the Hahn Ranch suffer from riparian degradation caused by grazing and loss of fish into an irrigation diversion. This project involves irrigation improvements that will eliminate the diversion and off-stream watering that will improve the distribution of cattle and reduce riparian grazing.

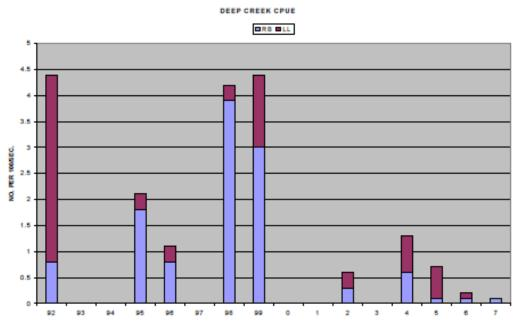


Figure 27. Brown and rainbow trout CPUE trend in Deep Creek (1992-2007).

Monitoring: Low streamflow has reduced rainbow trout fry abundance compared to the mid-1990's, and effects of whirling disease also appear to impact spawning success based on the declining trend in CPUE and the frequent observations of fish with deformities.

Yellowstone River Drainage

Soda Butte Creek Brook Trout Removal Project

WATER NAME: Soda Butte Creek (Yellowstone River)

DATA PROVIDED BY: Jim Olsen, FWP

FFI NUMBER: 048-2004 STATUS: Ongoing

Restoration Objectives: To protect pure-strain Yellowstone cutthroat trout from

hybridization with eastern brook trout.

Project Summary: Soda Butte Creek (Park County), which flows into Yellowstone Park near Cook City, supports an important population of Yellowstone cutthroat trout. However, a small un-named tributary near the headwaters supports an abundant brook trout population that threatens the cutthroat. This project involved treating the un-named tributary with the piscicide antimycin to control brook trout numbers. Chemical removal of brook trout occurred in September 2004, after tests determined the appropriate chemical and concentration needed. The preferred piscicide for this project was antimycin, a fungicide that is extremely toxic to fish at very low concentrations. Testing with antimycin in the unnamed tributary indicated it was not effective at the maximum application rate of 10 parts per billion (ppb), so, our alternative chemical, rotenone, was tested. Rotenone was effective at a concentration of 1 part per million (ppm). Potassium permanganate (KMnO₄) was used to detoxify the rotenone and prevent the treated waters from going beyond the treatment area. The entire length of stream (approximately 1 mile) was treated twice during the week of September 6th. More than 950 brook trout were removed from the unnamed tributary upstream from the Highway 212 culvert.

In July 2005, subsequent electrofishing in the unnamed tributary found one brook trout in the treated reach of the creek. The entire length of the unnamed tributary was electrofished a second time in August of 2005, and no brook trout were present. The creek will be electrofished one more time during 2006 to determine if brook trout are present in the stream, and if the chemical removal portion of the project was successful.

Monitoring: YNP fisheries crews perform annual population estimates in Soda Butte Creek. Their population section begins at the YNP border and extends downstream. During the 2004 survey, they also removed five brook trout in their section and in spot-electrofished areas downstream. In 2005, electrofishing was extended within YNP to the first highway bridge over Soda Butte Creek, approximately 3.5 miles. It was unclear from previous work how far into YNP brook trout extended. Our data, in conjunction with that from YNP, suggests brook trout decline precipitously from the park boundary downstream. Only 2 brook trout were captured from the Warm Springs picnic area downstream to the highway bridge. It is unclear, however, whether or not the expansion of brook trout has reached into the park, or whether habitat conditions are more favorable for brook trout outside the park.

Large numbers of brook trout present near Sheep Creek indicate colonization and use of

the lower reaches as a spawning area. Sheep Creek was sampled in its entirety in 2004, and 2 electrofishing passes were made from Soda Butte Creek to the Highway 212 culvert. Only one YCT (3.4 in) was captured. Sheep Creek upstream of Highway 212 to the falls was electrofished, and 9 YCT were captured ranging from 6-14 in. No brook trout and only one juvenile YCT were captured, so it is not likely that this tributary is being used for spawning by either species.

Woody Creek was also sampled from the bridge near Cooke City upstream approximately 0.3 miles. No brook trout were captured in the creek, but 76 YCT were, ranging in size from 4.7-13.7 in.

In 2004, a redd count was performed from Sheep to Guitar Creek to determine brook trout spawning. One brook trout redd was found and destroyed. During the redd survey, 2 small spring-fed tributaries were identified upstream of Guitar Creek—South Moose Meadow Creek on the south side and North Moose Meadow Creek originating approximately one-fourth mile upstream on the north side. Brook trout were seen in South Moose Meadow Creek, but none in the north creek. These streams were part of the electrofishing removals in 2005 when 29 brook trout were removed from South Moose Meadow Creek, and one brook trout from North Moose Meadow Creek. Warm Spring Creek in YNP was also sampled, and no brook trout were found. It appears from the data that the major tributaries to Soda Butte Creek do not contain brook trout, but the smaller spring-fed streams may be important brook trout habitats.

The last time these reaches of Soda Butte Creek and its tributaries were sampled was 1994. At that time, no brook trout were found downstream from Cooke City. Our data suggest the brook trout population has expanded greatly over the past decade and is no longer limited to the headwaters of the stream upstream of the McClaren Tailings. Natural reproduction has been documented downstream of Cooke City in the area between Sheep and Guitar creeks, and the offspring are migrating to other reaches of the Soda Butte Creek drainage. The increase in brook trout densities in this reach could be related to lower gradient and smaller substrate more suitable for spawning, or to the addition of the relatively pristine waters from the Sheep Creek drainage. The reason for greater fish density is unclear, but the data from 2004 and 2005 indicate this reach and that from Guitar Creek to Silvergate are where the majority of brook trout reside and where spawning is occurring. In order to mechanically remove brook trout, spawning must be eliminated. This has not occurred in two years of removal efforts, but substantial progress has been made in removing adult and juvenile fish, and in identifying the distribution of brook trout in order to direct future removal efforts. The reduction of brook trout numbers should also reduce their expansion into other areas within YNP. The current healthy status of the YCT population in the creek should give them a competitive advantage over the brook trout.

Goose Creek Brook Trout Removal Project

WATER NAME: Goose Creek (Yellowstone River) DATA PROVIDED BY: Jeremiah Wood, FWP

FFI NUMBER: 007-07 STATUS: Ongoing

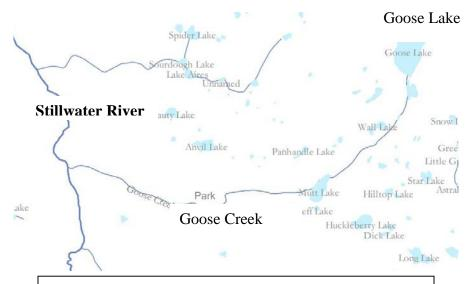


Figure 28. Map of Goose Creek and surrounding area.

Restoration Objectives: Goose Creek is a tributary to the upper Stillwater River in the mid-Yellowstone River drainage, near Cooke City, MT. Once a native Yellowstone cutthroat trout stream, Goose Creek was historically stocked with brook trout, which have taken over a large portion of the drainage. Goose Lake, at the head of the drainage, harbors a healthy population of pure Yellowstone cutthroat trout that now serves as the broodstock for MTFWP's YCT hatchery program. A natural cascade barrier has kept brook trout from invading Goose Lake in the past. Below this barrier, six miles of stream and three lakes contained a large brook trout population, with another cascade barrier present at their lower extent. The objective of this project was to remove brook trout from this six mile reach of stream and three lakes and replace them with pure Goose Lake strain YCT.

Project Summary: In the summers of 2007 and 2008, the lakes and creek were treated with the chemical rotenone via drip stations, gasoline-powered pumps, and backpack sprayers. Extensive use of a helicopter was needed to transport crews and equipment to the site due to the logistically challenging site location. Thousands of brook trout were removed in 2007, and a repeat treatment in 2008 resulted in the removal of a few dozen more brook trout that had been missed during the first treatment.

Monitoring: It appears that brook trout removal in the Goose Creek drainage was very successful, but not necessarily 100% complete. Therefore, we will likely propose to treat the area a third time in 2009 to guarantee success. In addition, a helicopter flight over the

Stillwater River downstream from the mouth of Goose Creek revealed a natural barrier waterfall, which presents the opportunity to remove brook trout from an additional 3-5 miles of stream, substantially increasing the number of YCT stream miles in the upper Stillwater River basin. We will pursue chemical treatment of Goose Creek and the upper Stillwater as a simultaneous brook trout removal project in 2009.

Thiel Creek Fish Barrier Project

WATER NAME: Thiel Creek (Yellowstone River) DATA PROVIDED BY: Jeremiah Wood, FWP

FFI NUMBER: 021-07 STATUS: Completed in 2008

Restoration Objectives: Thiel Creek (Carbon County), located NE of Red Lodge, has been selected as a refuge stream for genetically pure Yellowstone cutthroat trout. Brook trout have been removed from the stream above a natural temporary barrier. This project involved construction of a permanent barrier on Thiel Creek. The hope is to use this stream to sustain Yellowstone cutthroat from nearby streams that were damaged during the Derby Mountain fire.

Project Summary: As part of an effort to rescue YCT from Lower Deer Creek following the 2006 Derby Fire, fish were transferred from Lower Deer Creek and stocked into Thiel Creek. To make the creek suitable for Yellowstone cutthroat trout, brook trout had to be removed from Thiel. After it was determined that there were no natural barriers to upstream fish movement in Thiel Creek, a concrete barrier structure was created on private land approximately 3-4 miles downstream from its headwaters and brook trout were removed from the creek via backpack electrofishing. Yellowstone cutthroat trout were again transferred from Lower Deer and brook trout removal efforts continue.

It now appears that the fire effects do not pose a significant threat to the Lower Deer Creek YCT population, but recent genetics testing has shown that hybridization with rainbow trout now threatens this population. This indicates that Thiel Creek, as well as other possible refuge areas, remains very important to YCT restoration in the area. A long term solution to protect the Lower Deer Creek YCT population from hybridization and possible extinction includes building a barrier to prevent upstream movement by hybrids and nonnatives, and piscicide treatment above the barrier. This project would likely include using Thiel Creek fish as a donor source of YCT for reintroduction after treatment. Short term future work also includes transferring more YCT from Lower Deer Creek to Thiel Creek and exploring alternate means of brook trout removal above the barrier.

Monitoring: Will begin in 2009.

Emigrant Spring Creek Channel Restoration Project

WATER NAME: Emigrant Spring Creek (Yellowstone River)

DATA PROVIDED BY: Carol Endicott, FWP

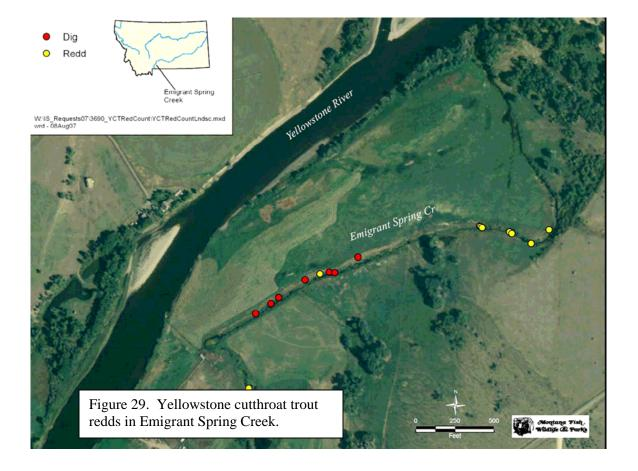
FFI NUMBER: 009-04 STATUS: Completed in 2005

Restoration Objectives: This project involved reconstructing the stream to a more natural meandering pattern, off-stream watering, and fencing.

Project Summary: Emigrant Spring Creek (Park County), located on the Richard Kinkie property, is a tributary to the Yellowstone River. The lower reaches of the stream support spawning trout from the Yellowstone but the 2,500 ft located on the Kinkie property were channelized in the 1950's. Land management practices have also contributed to the degradation. Emigrant Spring Creek has been the subject of several actions aimed at restoring the resident fishery and increasing recruitment of trout to the Yellowstone River. Improvements in irrigation efficiency decreased the amount of water used, while maintaining crop production and enhancing spring creek flows through irrigation returns. Additions to ranch infrastructure, such as riparian fencing and development of off-channel water sources, have decreased livestock grazing pressure on riparian vegetation and improved stream bank stability. Stream channel restoration converted overly wide and shallow reaches, which had accumulated over a foot of fine sediment, to a narrow, deep, meandering channel capable of transporting its sediment load. Combined, these actions improved habitat quality for all life history stages of salmonids and other members of the native fish assemblage using this small stream.

Monitoring: Nine redds and seven digs were apparent on June 19, 2007, with most redds clustered within a small reach of stream (Figure 29). Although only nine distinct redds were observed, these probably reflect the activity of considerably more spawning fish. Several redds were large, with lengths and widths sometimes exceeding eight feet. The apparent variable ages of redds in Emigrant Spring Creek suggests both Yellowstone cutthroat trout and rainbow trout are using this stream.

Observations of current habitat condition, combined with review of pre-project photos, indicate marked improvements in riparian health and vigor, and instream habitat on Emigrant Spring Creek. Pre-project photos show a wide and shallow stream channel with poor sediment transport capabilities and impaired riparian health and function. Conditions in June of 2007 were in marked contrast to pre-restoration condition. Riparian vegetation was robust with herbaceous and woody vegetation providing shade and overhead cover. The stream channel was narrow and deep, which provided better habitat to resident fish. The improved sediment transport capacity of the restored channel prevented accumulation of fine sediment on the streambed increased the suitability of this stream for spawning by trout, including the sensitive Yellowstone cutthroat trout.



Redd counts and habitat observations indicate the Emigrant Spring Creek restoration project was successful in meeting its objectives. The number, size, and apparent age of redds indicate this stream is supporting a Yellowstone cutthroat trout spawning run, as well as a rainbow trout run. Similarly, riparian vegetation, stream habitat, and water quality have improved substantially from restoration conditions. The strength of the spawning run in Emigrant Spring Creek, within just two spawning seasons after completion of the project, is an indicator of the project's success. The benefits will extend beyond Emigrant Spring Creek, by increasing recruitment of Yellowstone cutthroat trout to the Yellowstone River. This increases the fish's chances of persisting in the Yellowstone River and provides anglers with a unique experience to catch wild, native Yellowstone cutthroat trout. The conservation and recreational benefits to the larger river system justify the project expenditure and use of public funds.